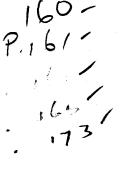
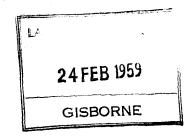
No. 8







NEW ZEALAND GAZETTE

Published by Authority

WELLINGTON: THURSDAY, 19 FEBRUARY 1959

Declaring Land to be Crown Land

COBHAM, Governor-General A PROCLAMATION

Pursuant to section 265 of the Maori Affairs Act 1953, I, Charles John, Viscount Cobham, the Governor-General of New Zealand, hereby declare the land described in the Schedule hereto to be Crown land and to be subject to the Land Act 1948.

SCHEDULE

SOUTH AUCKLAND LAND DISTRICT

ALL that piece of land containing 118 acres 3 roods 21 perches, more or less, being the land named by the Maori Land Court Wharepuhunga 15B Block, situated in Block XV, Wharepapa Survey District. (M.L. Plan 11696.)

Given under the hand of His Excellency the Governor-General, and issued under the Seal of New Zealand, this 12th day of February 1959.

[L.S.]

W. NASH, Minister of Maori Affairs.

GOD SAVE THE QUEEN!

(M.L.P. 1912/49)

Declaring Land to be Crown Land

COBHAM, Governor-General A PROCLAMATION

Pursuant to section 265 of the Maori Affairs Act 1953, I, Charles John, Viscount Cobham, the Governor-General of New Zealand, hereby declare the land described in the Schedule hereto to be Crown land and to be subject to the Land Act 1948 and that mortgage number 329151 shall be deemed to be merged in the freehold title of the said land.

SCHEDULE

WELLINGTON LAND DISTRICT

ALL that piece of land containing 1 rood 8 63 perches, more or less, being the land named by the Maori Land Court, Mahinawa 1c 2B 1, situated in Block I, Belmont Survey District, and being all the land in certificate of title, Volume 608, folio 95, Wellington Registry.

Given under the hand of His Excellency the Governor-General, and issued under the Seal of New Zealand, this 12th day of February 1959.

[L.S.]

W. NASH, Minister of Maori Affairs.

GOD SAVE THE QUEEN!

(M.A. 32/5/366)

· Declaring Lands in Marlborough Land District Vested in the Wellington Education Board as Sites for Public Schools to be Vested in Her Majesty the Queen

COBHAM, Governor-General A PROCLAMATION

Pursuant to subsection (6) of section 5 of the Education Lands Act 1949, I, Charles John, Viscount Cobham, the Governor-General of New Zealand, hereby proclaim and declare that the lands described in the Schedule hereto, being areas vested in the Wellington Education Board as sites for public schools, shall be vested in Her Majesty the Queen, freed and discharged from every educational trust affecting the same, but subject to all leases, encumbrances, liens, or easements affecting the same at the date hereof ments affecting the same at the date hereof.

SCHEDULE

MARLBOROUGH LAND DISTRICT

Section 15, Block XI, Clifford Bay Survey District: Area, 2 acres, more or less. (S.O. Plan 1208.)

Also Section 6, Block IV, Blue Mountain Survey District: Area, 1 acre 3 roods 38.6 perches, more or less. (S.O. Plan 1208.)

Area, 1 acre 3 roods 38.6 perches, more or less. (S.O. Plan 1275.)

Also Lot 18, D.P. 743, being part Section 2, Block I, Waihopai Registration District, situated in Block XIV, Avon Survey District: Area, 2 acres, more or less. All certificate of title, Volume 26, folio 94.

Also Lots 11 and 12, D.P. 848, and Lots 36 and 37, D.P. 1056, being part Section 1, Block IV, Cloudy Bay Survey District: Area, 1 acre, more or less.

Also Section 25, Block I, Arapawa Survey District: Area, 3 acres, more or less. (S.O. Plan 247.)

Also Section 5, Block IV, Gore Survey District: Area, 8 acres, more or less. (S.O. Plan 277.)

Also Section 1, Block VI, Gore Survey District: Area 9 acres 2 roods 12 perches, more or less. (S.O. Plan 1501.)

Also Section 53, Block VII, Gore Survey District: Area, 10 acres, more or less. (S.O. Plan 339.)

Also Section 1, Block VIII, Gore Survey District: Area, 3 acres, more or less. (S.O. Plan 248.)

Also Section 3, Block X, Gore Survey District: Area, 3 acres, more or less. (S.O. Plan 258.)

Also Section 2, Block XII, Gore Survey District: Area, 16 acres, more or less. (S.O. Plan 447.)

Also Section 10, Block XII, Gore Survey District: Area, 3 acres, more or less. (S.O. Plan 260.)

Also Section 3, Block X, Gore Survey District: Area, 3 acres, more or less. (S.O. Plan 337.)

Also Section 6, Block XXI, and part Section 9, Block XXII, Taylor Pass Survey District: Area, 27 acres 3 roods, more or less. Part of the land is comprised in certificate of title, Volume 45, folio 20. As shown on the plan marked L. and S. 6/6/12970 deposited in the Head Office, Department of Lands and Survey, at Wellington, and thereon edged red. (S.O. Plans 501 and 637.)

Given under the hand of His Excellency the Governor-General, and issued under the Seal of New Zealand.

Given under the hand of His Excellency the Governor-General, and issued under the Seal of New Zealand, this 9th day of February 1959.

R. BOORD, for the Minister of Lands. [L.S.] GOD SAVE THE QUEEN!

(L. and S. H.O. 6/6/1297; D.O. 8/1/2, 5, 24, 44, 58, 59, 60, 61, 62, 63, 64, 65, 66, 69)

Declaring Lands in Wellington and Otago Land Districts Vested in the Wanganui, Wellington, and Otago Education Boards as Sites for Public Schools to be Vested in Her Majesty the Queen

COBHAM, Governor-General A PROCLAMATION

PURSUANT to subsection (6) of section 5 of the Education Lands Act 1949, I, Charles John, Viscount Cobham, the Governor-General of New Zealand, hereby proclaim and declare that the lands described in the First Schedule hereto, being areas vested in the Wanganui and Wellington Education Boards, and the land described in the Second Schedule hereto, being an area vested in the Otago Education Board, as sites for public schools, shall be vested in Her Majesty the Queen, freed and discharged from every educational trust affecting the same, but subject to all leases, encumbrances, liens, or easements affecting the same at the date hereof.

FIRST SCHEDULE

WELLINGTON LAND DISTRICT

SECTION 34, Block IV, Tiriraukawa Survey District: Area, acres 1 rood 10 perches, more or less. Part certificate of title, Volume 105, folio 213. (S.O. Plan 24054.)

(L. and S. H.O. 6/6/1044; D.O. 8/1/199)

Also Section 41, Pakuratahi District, situated in Block XV, Akatarawa Survey District: Area, 2 acres 2 roods, more or less. All certificate of title, Volume 33, folio 181. (S.O. Plan 11954.)

(L. and S. H.O. 6/6/1044; D.O. 8/1/212)

SECOND SCHEDULE

OTAGO LAND DISTRICT

Part Sections 1 and 3, Block XC, Clutha Survey District: Area, 10 acres, more or less. As shown on the plan marked L. and S. 6/6/1165k deposited in the Head Office, Department of Lands and Survey at Wellington, and thereon edged red.

(L. and S. H.O. 6/6/1165; D.O. 8/1/238)

Given under the hand of His Excellency the Governor-General, and issued under the Seal of New Zealand, this 9th day of February 1959.

[L.S.]

R. BOORD, for the Minister of Lands.

GOD SAVE THE QUEEN!

Crown Land Set Apart for Road in Block V, Forest Hill Hundred, Southland County

COBHAM, Governor-General A PROCLAMATION

PURSUANT to the Public Works Act 1928, I, Charles John, Viscount Cobham, the Governor-General of New Zealand, hereby proclaim and declare that the Crown land described in the Schedule hereto is hereby set apart for road; and I also declare that this Proclamation shall take effect on and after the 23rd day of February 1959.

SCHEDULE

SOUTHLAND LAND DISTRICT

ALL that piece of land containing 3 roods 5·1 perches, situated in Block V, Forest Hill Hundred, Southland R.D., being part Section 338; as the same is more particularly delineated on the plan marked P.W.D. 158121 (S.O. 6451) deposited in the office of the Minister of Works at Wellington, and thereon coloured orange

Given under the hand of His Excellency the Governor-General, and issued under the Seal of New Zealand, this 9th day of February 1959.

H. WATT, Minister of Works.

GOD SAVE THE QUEEN!

(P.W. 62/18/132/0; D.O. 28/12/132/0)

Crown Land and Portion of a Public Reserve Set Apart for a Public School in Block XIV, Matakohe Survey District

COBHAM, Governor-General A PROCLAMATION

PURSUANT to the Public Works Act 1928, I, Charles John, Viscount Cobham, the Governor-General of New Zealand, hereby proclaim and declare that the Crown land described in the First Schedule hereto and the portion of a public reserve described in the Second Schedule hereto is hereby set apart for a public school; and I also declare that this Proclamation shall take effect on and after the 23rd day of February 1959.

FIRST SCHEDULE

NORTH AUCKLAND LAND DISTRICT

ALL that piece of Crown land containing 2 acres 1 rood 18.2 perches, situated in Block XIV, Matakohe Survey District, Auckland R.D., and being Allotment 69, Suburbs of Matakohe.

SECOND SCHEDULE

NORTH AUCKLAND LAND DISTRICT

ALL that portion of a public reserve containing 2 acres 3 roods 35.5 perches, situated in Block XIV, Matakohe Survey District, Auckland R.D., and being Allotment 67, Suburbs of Matakohe.

Given under the hand of His Excellency the Governor-General, and issued under the Seal of New Zealand, this 9th day of February 1959.

H. WATT, Minister of Works.

GOD SAVE THE QUEEN!

(P.W. 31/981; D.O. 50/23/60/0)

Additional Land Taken for a Public School in the Borough of Howick

COBHAM, Governor-General

A PROCLAMATION

Pursuant to the Public Works Act 1928, I, Charles John, Viscount Cobham, the Governor-General of New Zealand, hereby proclaim and declare that the additional land described in the Schedule hereto is hereby taken for a public school; and I also declare that this Proclamation shall take effect on and after the 23rd day of February 1959.

SCHEDULE

NORTH AUCKLAND LAND DISTRICT

ALL that piece of land containing 34.5 perches, situated in Block III, Otahuhu Survey District, Borough of Howick, Auckland R.D., and being part Lot 6, D.P. 28576, being part Allotment 8, Section 10, Small Farms near Village of Howick; as the same is more particularly delineated on the plan marked P.W.D. 158064 (S.O. 41103) deposited in the office of the Minister of Works at Wellington, and thereon coloured blue.

Given under the hand of His Excellency the Governor-General, and issued under the Seal of New Zealand, this 9th day of February 1959.

H. WATT, Minister of Works.

GOD SAVE THE QUEEN!

(P.W. 31/2076; D.O. 23/293/0)

Land Taken for a Public School in Block V, Clyde Survey District

COBHAM, Governor-General A PROCLAMATION

PURSUANT to the Public Works Act 1928, I, Charles John, Viscount Cobham, the Governor-General of New Zealand, hereby proclaim and declare that the land described in the Schedule hereto is hereby taken for a public school; and I also declare that this Proclamation shall take effect on and after the 23rd day of February 1959.

SCHEDULE

ALL that piece of land in the Hawke's Bay Land District containing 5 acres 3 roods 10 perches, situated in Block V, Clyde Survey District, Hawke's Bay R.D., and being part Lot 3, D.P. 7812, part Taumata-O-Teo 26B 2 Block; as the same is more particularly delineated on the plan marked P.W.D. 158071 (S.O. 3103) deposited in the office of the Minister of Works at Wellington, and thereon coloured orange.

Given under the hand of His Excellency the Governor-General, and issued under the Seal of New Zealand, this 12th day of February 1959.

H. WATT, Minister of Works.

GOD SAVE THE QUEEN!

(P.W. 31/2047; D.O. 13/67/1)

Additional Land Taken for a Public School in the City of Wanganui

COBHAM, Governor-General A PROCLAMATION

Pursuant to the Public Works Act 1928, I, Charles John, Viscount Cobham, the Governor-General of New Zealand, hereby proclaim and declare that the additional land described in the Schedule hereto is hereby taken for a public school; and I also declare that this Proclamation shall take effect on and after the 23rd day of February 1959.

SCHEDULE

WELLINGTON LAND DISTRICT

ALL that piece of land containing 3 acres and 14 perches, situated in Block III, Westmere Survey District, City of Wanganui, Wellington R.D., being part of the land on D.P. 5485, being part Section 24, Right Bank Wanganui River; as the same is more particularly delineated on the plan marked P.W.D. 158187 (S.O. 24275) deposited in the office of the Minister of Works at Wellington, and thereon coloured orange.

Given under the hand of His Excellency the Governor-General, and issued under the Seal of New Zealand, this 12th day of February 1959.

H. WATT, Minister of Works.

GOD SAVE THE QUEEN!

(P.W. 31/77; D.O. 46/38/0.

Additional Land Taken for a Public School in the City of Nelson

COBHAM, Governor-General A PROCLAMATION

Pursuant to the Public Works Act 1928, I, Charles John, Viscount Cobham, the Governor-General of New Zealand, hereby proclaim and declare that the additional land described in the Schedule hereto is hereby taken for a public school; and I also declare that this Proclamation shall take effect on and after the 23rd day of February 1959.

SCHEDULE

NELSON LAND DISTRICT

ALL that piece of land containing 1 rood 8.2 perches, situated in the City of Nelson, Nelson R.D., being part Section 874, City of Nelson. Balance certificate of title, Volume 96, folio 93, Nelson Land Registry.

Given under the hand of His Excellency the Governor-General, and issued under the Seal of New Zealand, this 10th day of February 1959.

[L.S.]

H. WATT, Minister of Works.

GOD SAVE THE QUEEN!

(P.W. 31/774/1; D.O. 13/4/38/0)

Land Taken for State Housing Purposes in the City of Timaru, Subject to Certain Rights and Restrictions

COBHAM, Governor-General A PROCLAMATION

COBHAM, Governor-General

A PROCLAMATION

Pursuant to the Public Works Act 1928, I, Charles John, Viscount Cobham, the Governor-General of New Zealand, hereby proclaim and declare that the land described in the Schedule hereto is hereby taken for State housing purposes, subject as to Lots 1 to 7, 16 to 49, 52 to 56 (all inclusive), D.P. 19053, to the building-line restriction contained in Notice No. 456831, and as to Lots 3 to 25 (inclusive), D.P. 19367, to the building-line restriction contained in Notice No. 483069, subject as to the land in certificates of title, Volume 598, folio 83, Volume 618, folio 94, and Volume 704, folio 45, to the fencing covenants contained in memoranda of transfer Nos. 390212, 404061, and 147529 respectively, subject as to Lots 13 and 14, D.P. 19367, to pipeline certificate No. 481645, subject as to Lot 42, D.P. 19053, to the drainage easement created by memorandum of transfer Nos. 287504 and 443711, subject as to Lot 4, D.P. 19053, to the drainage easement created by memorandum of transfer Nos. 287504 and 443711, subject as to Lot 3, D.P. 19053, to the drainage easement created by memorandum of transfer No. 443714, subject as to Lot 2, D.P. 19053, to the drainage easement created by memorandum of transfer No. 443716, subject as to Lot 1, D.P. 19053, to the drainage easement created by memorandum of transfer No. 459651, subject as to Lot 32, D.P. 19053, to the drainage easement created by memorandum of transfer No. 459651, subject as to Lot 32, D.P. 19053, to the drainage easement created by memorandum of transfer No. 487604 and 487605, subject as to Lot 6, D.P. 19367, to the drainage easement created by memorandum of transfer No. 487606, subject as to Lots 6, 7, and 8, D.P. 19367, to the drainage easement created by memorandum of transfer No. 487608, subject as to Lot 8, D.P. 19367, to the drainage easement created by memorandum of transfer No. 487608, subject as to Lot 9, D.P. 19367, to the drainage easement created by memorandum of transfer No. 487609, subject as to Lot 9, D.P.

easement created by memorandum of transfer No. 487610, subject as to Lot 11, D.P. 19367, to the drainage easement created by memorandum of transfer No. 487611, subject as to Lot 12, D.P. 19367, to the drainage easement created by memorandum of transfer No. 487612, subject as to Lot 19, D.P. 19367, to the drainage easement created by memorandum of transfer No. 487612, subject as to Lot 19, D.P. 19367, to the drainage easement created by memorandum memorandum of transfer No. 487612, subject as to Lot 19, D.P. 19367, to the drainage easement created by memorandum of transfer No. 487613, subject as to Lots 24 and 25, D.P. 19367, to the drainage easement created by memorandum of transfer No. 487614, and subject as to Lot 13, D.P. 19367, to the drainage easement created by memorandum of transfer No. 492772, Canterbury Land Registry; and I also declare that this Proclamation shall take effect on and after the 23rd day of February 1959.

SCHEDULE

CANTERBURY LAND DISTRICT

ALL that piece of land containing 12 acres 2 roods 36 5 perches, situated in the City of Timaru, being Lots 1 to 7, 16 to 49, and 52 to 56 (all inclusive), D.P. 19053, and Lots 1 to 25 (inclusive), D.P. 19367, being part Rural Sections 2015, 2139, 38422, 2516, and 2139. All certificates of title, Volume 718, folio 14, and Volume 641, folio 50, balance certificates of title, Volume 551, folio 69, Volume 553, folio 90, Volume 598, folio 83, Volume 618, folio 94, Volume 651, folio 90, Volume 689, folio 36, and Volume 704, folio 45, and part certificate of title, Volume 689, folio 35, Canterbury Land Registry.

Given under the hand of His Excellency the Governor-General, and issued under the Seal of New Zealand, this 9th day of February 1959.

H. WATT, Minister of Works.

GOD SAVE THE QUEEN!

(H.C. 4/68/74; D.O. 40/85/12)

Land Taken for State Housing Purposes in the Borough of Masterton

COBHAM, Governor-General A PROCLAMATION

PURSUANT to the Public Works Act, 1928, I, Charles John, Viscount Cobham, the Governor-General of New Zealand, hereby proclaim and declare that the land described in the Schedule hereto is hereby taken for State housing purposes; and I also declare that this Proclamation shall take effect on and after the 23rd day of February 1959.

SCHEDULE

WELLINGTON LAND DISTRICT

ALL that piece of land containing 29.47 perches, situated in the Borough of Masterton, Wellington R.D., being part Section 17, Masterton Small Farm Settlement; as the same is more particularly delineated on the plan marked P.W.D. 158169 (S.O. 24230) deposited in the office of the Minister of Works at Wellington, and thereon coloured orange.

Given under the hand of His Excellency the Governor-General, and issued under the Seal of New Zealand, this 12th day of February 1959.

[L.S.]

H. WATT, Minister of Works.

GOD SAVE THE QUEEN!

(H.C. 4/28/52; D.O. 32/18/150)

Land Taken for State Housing Purposes in the Borough of Carterton

COBHAM, Governor-General A PROCLAMATION

PURSUANT to the Public Works Act 1928, I, Charles John, Viscount Cobham, the Governor-General of New Zealand, hereby proclaim and declare that the land described in the Schedule hereto is hereby taken for State housing purposes; and I also declare that this Proclamation shall take effect on and after the 23rd day of February 1959.

SCHEDULE

WELLINGTON LAND DISTRICT

ALL those pieces of land situated in the Borough of Carterton, Wellington R.D., described as follows:

0 0 8:58 Parts Section 211, Taratahi Plain Block.

As the same are more particularly delineated on the plan marked P.W.D. 157548 (S.O. 23536) deposited in the office of the Minister of Works at Wellington, and thereon coloured

Given under the hand of His Excellency the Governor-General, and issued under the Seal of New Zealand, this 9th day of February 1959.

H. WATT, Minister of Works. GOD SAVE THE QUEEN!

(H.C. 4/167/8; D.O. 32/66/29)

Land Taken for State Housing Purposes in Block VI, Christ-church Survey District

COBHAM, Governor-General A PROCLAMATION

Pursuant to the Public Works Act 1928, I, Charles John, Viscount Cobham, the Governor-General of New Zealand, hereby proclaim and declare that the land described in the Schedule hereto is hereby taken for State housing purposes; and I also declare that this Proclamation shall take effect on and after the 23rd day of February 1959.

SCHEDULE

CANTERBURY LAND DISTRICT

ALL that piece of land containing 1 acre 1.5 perches, situated in Block VI, Christchurch Survey District, Canterbury R.D., and being part Rural Section 330; as the same is more particularly delineated on the plan marked P.W.D. 158174 (S.O. 9458) deposited in the office of the Minister of Works at Wellington and thereon coloured series. Wellington, and thereon coloured sepia.

Given under the hand of His Excellency the Governor-General, and issued under the Seal of New Zealand, this 12th day of February 1959.

H. WATT, Minister of Works.

GOD SAVE THE OUEEN!

(H.C. 4/2/468; D.O. 40/84/29/12)

Land Taken for Police Purposes (Residence) in the Borough of Gore

COBHAM, Governor-General A PROCLAMATION

Pursuant to the Public Works Act 1928, I, Charles John, Viscount Cobham, the Governor-General of New Zealand, hereby proclaim and declare that the land described in the Schedule hereto is hereby taken for police purposes (residence); and I also declare that this Proclamation shall take effect on and after the 23rd day of February 1959.

SCHEDULE

SOUTHLAND LAND DISTRICT

ALL that piece of land situated in the Borough of Gore containing 32 perches, being Lot 26, D.P. 1578, being also part Section 313, Block LXXI, Hokonui Survey District. All certificate of title, Volume 188, folio 99, Southland Land Registry.

Given under the hand of His Excellency the Governor-General, and issued under the Seal of New Zealand, this 31st day of January 1959.

H. WATT, Minister of Works.

GOD SAVE THE QUEEN!

(P.W. 25/249; D.O. 25/42/0)

Land Taken for Better Utilisation in Block XIV, Christchurch Survey District

COBHAM, Governor-General A PROCLAMATION

Pursuant to the Public Works Act 1928, I, Charles John, Viscount Cobham, the Govenor-General of New Zealand, hereby proclaim and declare that the land described in the Schedule hereto is hereby taken for better utilisation; and I also declare that this Proclamation shall take effect on and after the 23rd day of February 1959.

SCHEDULE

CANTERBURY LAND DISTRICT

ALL those pieces of land situated in Block XIV, Christchurch Survey District, Canterbury R.D., described as follows:

A. R. P.

Being

0 0

Being \
Lots 1, 2, 3, 4, and 6, D.P. 8223, being part Rural Section 145. Part certificate of title, Volume 393, folio 234, Canterbury Land Registry.

Part Lot 5, D.P. 8223, being part Rural Section 145; as the same is more particularly delineated on the plan marked P.W.D. 158128 (S.O. 9469) deposited in the office of the Minister of Works at Wellington, and thereon coloured blue 0 2 28

Given under the hand of His Excellency the Governor-General, and issued under the Seal of New Zealand, this 7th day of February 1959.

[L.S.]

H. WATT, Minister of Works.

GOD SAVE THE QUEEN!

(P.W. 71/14/2/0; D.O. 40/26/4)

Land Taken for a Rubbish-tip Site in Block VIII, Tokomaru Survey District, Waiapu County

COBHAM, Governor-General A PROCLAMATION

PURSUANT to the Public Works Act 1928, I, Charles John, Viscount Cobham, the Governor-General of New Zealand, hereby proclaim and declare that the land described in the Schedule hereto is hereby taken for a rubbish-tip site, and shall vest in the Chairman, Councillors, and Inhabitants of the County of Waiapu, as from the date hereinafter mentioned; and I also declare that this Proclamation shall take effect on and after the 23rd day of February 1959.

SCHEDULE

GISBORNE LAND DISTRICT

ALL those pieces of land situated in Block VIII, Tokomaru Survey District, Waiapu County, Gisborne R.D., described as follows:

R. P. Being

Part roadway (Mangahauini No. 7 Block); col-oured sepia on plan. Section 86, part Mangahauini No. 7 Block; col-0 1 2.2

1 24 oured orange on plan.

As the same are more particularly delineated on the plan marked P.W.D. 158123 (S.O. 5040) deposited in the office of the Minister of Works at Wellington, and thereon coloured as above mentioned.

Given under the hand of His Excellency the Governor-General, and issued under the Seal of New Zealand, this 9th day of February 1959.

[L.S.]

H. WATT, Minister of Works.

GOD SAVE THE QUEEN!

(P.W. 50/947; D.O. 9/179)

Land and an Easement Over Land Taken for the Develop-ment of Water Power (Substation) in Block XIV, Invercargill Hundred

COBHAM, Governor-General A PROCLAMATION

A PROCLAMATION

Pursuant to the Public Works Act 1928, I, Charles John, Viscount Cobham, the Governor-General of New Zealand, hereby proclaim and declare that the land described in the First Schedule hereto is hereby taken for the development of water power (substation); and I also hereby proclaim that an easement is hereby taken for the development of water power (substation) over the land described in the Second Schedule hereto, vesting in Her Majesty the Queen full and free right, liberty, license, and authority in perpetuity to construct and use a right of way, with the right for Her Majesty's servants, agents, and workmen from time to time and at all times hereafter, to go, pass, and repass, with or without horses or other animals or vehicles, over the said land, and to maintain, repair, and keep open the said right of way for the purpose of providing access to the land described in the First Schedule hereto, such easement to be appurtenant to the said land described in the said First Schedule.

FIRST SCHEDULE

SOUTHLAND LAND DISTRICT

ALL that piece of land containing 2 roods 19 perches, situated in Block XIV, Invercargill Hundred, Southland R.D., being part Section 28; coloured orange on plan.

SECOND SCHEDULE

SOUTHLAND LAND DISTRICT

ALL that piece of land containing 11.3 perches, situated in Block XIV, Invercargill Hundred, Southland R.D., being part Section 28 (L.T.P. 16); coloured blue on plan.

As the same are more particularly delineated on the plan marked P.W.D. 157952 (S.O. 6554) deposited in the office of the Minister of Works at Wellington, and thereon coloured as above mentioned.

Given under the hand of His Excellency the Governor-General, and issued under the Seal of New Zealand, this 31st day of January 1959.

H. WATT, Minister of Works.

GOD SAVE THE QUEEN!

(P.W. 92/15/165/6; D.O. 92/15/165/6)

Land Taken for Soil Conservation and River Control Purposes in Blocks I and VII, Waimata Survey District, and Block I, Turanganui Survey District

COBHAM, Governor-General A PROCLAMATION

PURSUANT to the Public Works Act 1928, I, Charles John, Viscount Cobham, the Governor-General of New Zealand, hereby proclaim and declare that the land described in the Schedule hereto is hereby taken for soil conservation and river control purposes, and shall vest in the Poverty Bay Catchment Board as from the date hereinafter mentioned; and I also declare that this Proclamation shall take effect on and after the 23rd day of February 1959 and after the 23rd day of February 1959.

SCHEDULE

ALL those pieces of land in the Gisborne Land District, Gisborne R.D., described as follows:

Situated in Block I, Waimata Survey District:

Being Part Lot 26, D.P. 2142, part Repongaere No. 2
Block; coloured orange on plan P.W.D. 158103.
(S.O. 4962.)

Parts Lot 27, D.P. 2142, part Repongaere No. 2
Block; coloured sepia on plan P.W.D. 158103.
(S.O. 4962.)

Part Repongere 45, 2 Plantage 1 12970 2 13 0 27·1 2 12·5 0

Part Repongaere 4D 2 Block; coloured blue on plan P.W.D. 158103. (S.O. 4962.) 0 0 29

Situated in Block VIII, Waimata Survey District:

A.	R. P.	Being
125/2	0 5	Part Lot 8, D.P. 2492, part Pukepapa G Block;
ا ته شم		coloured orange on plan P.W.D. 158104.
		(S.O. 5076.)
13	2 21	Part Lot 7, D.P. 2492, part Pukepapa G and F
		Blocks; coloured orange on plan P.W.D. 158104.
		(S.O. 5076.)
\10	1 39	Part Lot 6, D.P. 2492, part Pukepapa F Block;
		coloured orange on plan P.W.D. 158104.
		(S.O. 5076.)
13	3 30	Part Lot 5, D.P. 2492, part Pukepapa F Block;
	3 30	coloured orange on plan P.W.D. 158104.
		(S.O. 5076.)
/0	0 28	Accretion to Lot 5, D.P. 2492, part Pukepapa F
_		Block; coloured sepia on plan P.W.D. 158104.
•		(S.O. 5076.)

Situated in Block I, Turanganui Survey District:

Being Part Section 78, Patutahi Suburban; coloured sepia on plan P.W.D. 158127. (S.O. 4957.)
Part Section 79, Patutahi Suburban; coloured blue on plan P.W.D. 158127. (S.O. 4957.)
Part Section 40, Patutahi Suburban; edged sepia on plan P.W.D. 158127. (S.O. 4957.) 0 25.1 0 16.9

0 7

As the same are more particularly delineated on the plans marked and coloured as above mentioned and deposited in the office of the Minister of Works at Wellington.

Given under the hand of His Excellency the Governor-General, and issued under the Seal of New Zealand, this 7th day of February 1959.

H. WATT, Minister of Works.

GOD SAVE THE QUEEN!

(P.W. 96/197000/0; D.O. 6/6/2/4)

Land Taken for Road in Blocks VI and VII, Otahuhu \$5/73.0 0 7.8 Survey District

COBHAM, Governor-General A PROCLAMATION

PURSUANT to the Public Works Act 1928, I, Charles John, Viscount Cobham, the Governor-General of New Zealand, hereby proclaim and declare that the land described in the Schedule hereto is hereby taken for road; and I also declare that this Proclamation shall take effect on and after the 23rd day of February 1959.

SCHEDULE

NORTH AUCKLAND LAND DISTRICT

ALL that piece of land containing 3.5 perches, situated in Blocks VI and VII, Otahuhu Survey District, Auckland R.D., and being part Lot 9, D.P. 13368, being part Allotment 7, Parish of Manurewa; as the same is more particularly delineated on the plan marked P.W.D. 158024 (S.O. 41101) deposited in the office of the Minister of Works at Wellington, and thereon coloured yellow.

Given under the hand of His Excellency the Governor-General, and issued under the Seal of New Zealand, this 9th day of February 1959.

H. WATT, Minister of Works. [L.S.]

GOD SAVE THE QUEEN!

(P.W. 34/2498; D.O. 2/192/156)

Land Taken for Road in Block VI, Waitemata Survey District, Waitemata County

COBHAM, Governor-General A PROCLAMATION

Pursuant to the Public Works Act 1928, I, Charles John, Viscount Cobham, the Governor-General of New Zealand, hereby proclaim and declare that the land described in the Schedule hereto is hereby taken for road; and I also declare that this Proclamation shall take effect on and after the 23rd day of February 1959.

SCHEDULE

NORTH AUCKLAND LAND DISTRICT

ALL those pieces of land situated in Block VI, Waitemata Survey District, Auckland R.D., described as follows:

Being 2 9

Part Lot 7, D.P. 24508, being part Allotment 8, Paremoremo Parish; coloured blue, edged blue, on plan.
0 2 16.2 Part Lot 9, D.P. 24508, being part Allotment 8, Paremoremo Parish; coloured blue on plan.

As the same are more particularly delineated on the plan marked P.W.D. 158183 (S.O. 40651) deposited in the office of the Minister of Works at Wellington, and thereon coloured as above mentioned.

Given under the hand of His Excellency the Governor-General, and issued under the Seal of New Zealand, this 12th day of February 1959.

[L.S.] H. WATT, Minister of Works.

GOD SAVE THE QUEEN!

(P.W. 34/1042; D.O. 15/15/0)

Land Taken for Road and for Stream Diversion in Block IV,
Opotiki Survey District

COBHAM, Governor-General

A PROCLAMATION

PURSUANT to the Public Works Act 1928, I, Charles John, Viscount Cobham, the Governor-General of New Zealand, hereby proclaim and declare that the land described in the First Schedule hereto is hereby taken for road and the land described in the Second Schedule hereto is hereby taken for stream diversion; and I also declare that this Proclamation shall take effect on and after the 23rd day of February 1959.

FIRST SCHEDULE

LAND TAKEN FOR ROAD

ALL those pieces of land in the Gisborne Land District, situated in Block IV, Opotiki Survey District, Gisborne R.D., described as follows:

86/215 A. R. P. 0 8.7 Being Part Lot 2, D.P. 3268, part Allotment 350, Waioeka

Parish; coloured orange on plan.
Part Lot 1, D.P. 3268, part Allotment 350, Waioeka
Parish; coloured sepia on plan.
Part Tirohanga Stream Bed; coloured yellow on 0 . 0 6

plan. Part Allotment 259, Waioeka Parish; coloured 1 0 28.7 sepia on plan.

SECOND SCHEDULE

LAND TAKEN FOR STREAM DIVERSION Being

A. R. P. 0 2 35 Part Allotment 259, Waioeka Parish; coloured blue on plan.
0 10 2 Part closed road; coloured green, edged sepia, on

plan. Part Allotment 265, Waioeka Parish; coloured

1 16.3 orange on plan.

As the same are more particularly delineated on the plan marked P.W.D. 158094 (S.O. 5093) deposited in the office of the Minister of Works at Wellington, and thereon coloured as above mentioned.

Given under the hand of His Excellency the Governor-General, and issued under the Seal of New Zealand, this 9th day of February 1959.

H. WATT, Minister of Works. [L.S.]

GOD SAVE THE QUEEN!

(P.W. 70/4/45/0; D.O. 24/45/4/7)

Land Taken for the Use, Convenience, or Enjoyment of a Road in Block IVA, Turanganui Survey District

COBHAM, Governor-General A PROCLAMATION

PURSUANT to the Public Works Act 1928, I, Charles John, Viscount Cobham, the Governor-General of New Zealand, hereby proclaim and declare that the land described in the Schedule hereto is hereby taken for the use, convenience, or enjoyment of a road; and I also declare that this Proclamation shall take effect on and after the 23rd day of Eabrupy 1950. February 1959.

SCHEDULE

GISBORNE LAND DISTRICT

ALL those pieces of land situated in Block IVA, Tura Survey District, Gisborne R.D., described as follows: Turanganui

1 2.4 Lot 33, D.P. 3955, being part Pouawa No. 1
Block. All certificate of title, Volume 101,
folio 33, Gisborne Land Registry.

1 16.1 Lots 29, 30, 31, 32, and 34, D.P. 3955, being
part Pouawa No. 1 Block. Part certificate of
title, Volume 64, folio 250, Gisborne Land

Registry.

0 9.8 Part Lot 17, D.P. 3955, being part Pouawa No.

1 Block; as the same is more particularly delineated on the plan marked P.W.D. 158190 (S.O. 5050) deposited in the office of the Minister of Works at Wellington, and thereon coloured orange.

Given under the hand of His Excellency the Governor-General, and issued under the Seal of New Zealand, this 13th day of February 1959.

H. WATT, Minister of Works.

GOD SAVE THE QUEEN!

(P.W. 70/4/24/0; D.O. 24/24/4/7)

Land Taken for Road in Block IV, Invercargill Hundred, Southland County

COBHAM, Governor-General A PROCLAMATION

PURSUANT to the Public Works Act 1928, I, Charles John, Viscount Cobham, the Governor-General of New Zealand, hereby proclaim and declare that the land described in the Schedule hereto is hereby taken for road; and I also declare that this Proclamation shall take effect on and after the 23rd day of February 1959.

SCHEDULE

SOUTHLAND LAND DISTRICT

ALL that piece of land containing 0.5 of a perch, situated in Block IV, Invercargill Hundred, Southland R.D., being part Lot 10, D.R.P. 5, being also part Section 12; as the same is more particularly delineated on the plan marked P.W.D. 158122 (S.O. 6426) deposited in the office of the Minister of Works at Wellington and thereon coloured orange. Works at Wellington, and thereon coloured orange.

Given under the hand of His Excellency the Governor-General, and issued under the Seal of New Zealand, this 9th day of February 1959.

[L.S.]

H. WATT, Minister of Works.

GOD SAVE THE QUEEN!

(P.W. 47/102; D.O. 18/767/51/1)

Land Taken for Road in Block I, Waimea Survey District, and Block II, Moutere Survey District, Waimea County

COBHAM, Governor-General A PROCLAMATION

PURSUANT to the Public Works Act 1928, I, Charles John, Viscount Cobham, the Governor-General of New Zealand, hereby proclaim and declare that the land described in the Schedule hereto is hereby taken for road; and I also declare that this Proclamation shall take effect on and after the 23rd day of February 1959.

SCHEDULE

NELSON LAND DISTRICT

ALL those pieces of land situated in the Nelson Registration District described as follows:

Situated in Block I, Waimea Survey District:

R. P. Being
0 28.9 | Parts land on D.P. 1503, being parts Section
1 38.3 | 193, District of Moutere; coloured orange on plan.

Being

0 0 6.7 Part Section 217, District of Moutere; coloured

0 0 24 1

Part Section 217, District of Modelets, colored sepia on plan.

Part land on D.P. 4156, being part Section 193,
District of Moutere; coloured sepia on plan.

Part land on D.P. 1503, being part Section 194,
District of Moutere; coloured orange on plan. 0 25 1

Situated in Block II, Moutere Survey District:

R. P. Being
 1 3·3 Part Lot 8, D.P. 639, being part Section 53, District of Moutere Hills; coloured blue on plan.

As the same are more particularly delineated on the plan marked P.W.D. 158160 (S.O. 10070) deposited in the office of the Minister of Works at Wellington, and thereon coloured as above mentioned.

Given under the hand of His Excellency the Governor-General, and issued under the Seal of New Zealand, this 12th day of February 1959.

H. WATT, Minister of Works.

GOD SAVE THE QUEEN!

(P.W. 62/11/163/0; D.O. D/163/0)

Land Taken in Connection with Street Widening in the City of Wellington

COBHAM, Governor-General A PROCLAMATION

PURSUANT to the Public Works Act 1928, I, Charles John, Viscount Cobham, the Governor-General of New Zealand, viscount Cobnam, the Governor-General of New Zealand, hereby proclaim and declare that the land described in the Schedule hereto is hereby taken in connection with street widening and shall vest in the Mayor, Councillors, and Citizens of the City of Wellington as from the date hereinafter mentioned; and I also declare that this Proclamation shall take effect on and after the 23rd day of February 1959.

SCHEDULE

WELLINGTON LAND DISTRICT

ALL that piece of land containing 1 24 perches, situated in the City of Wellington, Wellington R.D., being part Section 173, Town of Wellington; as the same is more particularly delineated on the plan marked P.W.D. 158120 (S.O. 24147) deposited in the office of the Minister of Works at Wellington, and thereon coloured blue.

Given under the hand of His Excellency the Governor-General, and issued under the Seal of New Zealand, this 9th day of February 1959.

[L.S.]

H. WATT, Minister of Works.

GOD SAVE THE QUEEN!

(P.W. 51/1779; D.O. 9/268)

Land Proclaimed as Street in the Borough of Ngaruawahia

COBHAM, Governor-General A PROCLAMATION

PURSUANT to section 29 of the Public Works Amendment Act 1948, I, Charles John, Viscount Cobham, the Governor-General of New Zealand, hereby proclaim as street the land described in the Schedule, hereby described in the Schedule hereto.

SCHEDULE

SOUTH AUCKLAND LAND DISTRICT

ALL those pieces of land situated in the Borough of Ngaruawahia, described as follows:

Being 0 0 0 9

R. P. Being

0 0.9 Lots 19, 20, and 21, D.P. S. 407, being parts Allotments 288, 294, and 309, Town of Newcastle. Part certificate of title, Volume 48, folio 283, Auckland Land Registry.

10 0.32 Lot 4, D.P. S. 412, being part Allotment 315, Town of Newcastle. Part certificate of title, Volume 97, folio 243, Auckland Land Registry.

10 0.3 Lot 20, D.P. S. 408, being part Allotment 1694, Town of Newcastle. Balance certificate of title, Volume 63, folio 294, Auckland Land Registry.

10 2.52 Lot 7, D.P. S. 420, being part Allotment 91, Suburbs of Newcastle South, and Lots 20, 21, 22, and 23, D.P. S. 426, being parts Allotments 203, 202, 197, and 208, Town of Newcastle. Part certificate of title, Volume 1425, folio 24, Auckland Land Registry.

11 Given under the hand of His Excellency the Governor-

Given under the hand of His Excellency the Governor-General, and issued under the Seal of New Zealand, this 9th day of February 1959.

[L.S.]

H. WATT, Minister of Works.

GOD SAVE THE QUEEN!

(P.W. 51/3952; D.O. 54/29)

Land Proclaimed as Road in Block I, Oroua Survey District, Oroua County

COBHAM, Governor-General A PROCLAMATION

PURSUANT to section 29 of the Public Works Amendment Act 1948, I, Charles John, Viscount Cobham, the Governor-General of New Zealand, hereby proclaim as road the land described in the Schedule hereto.

SCHEDULE

WELLINGTON LAND DISTRICT

ALL that piece of land containing 1 rood 3 perches, situated in Block I, Oroua Survey District, Wellington R.D., being part Lot 7, D.P. 1599, being part Section 17 of Subdivision F, Manchester Block; as the same is more particularly delineated on the plan marked P.W.D. 158185 (S.O. 24148) deposited in the office of the Minister of Works at Wellington, and thereon coloured blue.

Given under the hand of His Excellency the Governor-General, and issued under the Seal of New Zealand, this 13th day of February 1959.

H. WATT, Minister of Works.

GOD SAVE THE QUEEN!

(P.W. 62/8/830/0; D.O. 9/377/1)

Land Proclaimed as Road in Block XIII, Otahoua Survey District

COBHAM, Governor-General A PROCLAMATION

Pursuant to section 29 of the Public Works Amendment Act 1948, I, Charles John, Viscount Cobham, the Governor-General of New Zealand, hereby proclaim as road the land described in the Schedule hereto.

SCHEDULE

WELLINGTON LAND DISTRICT

ALL those pieces of land, situated in Block XIII, Otahoua Survey District, described as follows:

A.	R. P.	Being
0	0 7.2 }	Parts A/1763, being parts Section 19, Tupuru-
0	0 0.6 }	puru Block; coloured sepia on plan.
0	0 14.4	
0	1 19.2	Parts D.P. 4533, being parts Section 19, Tupuru-
0	0 22	puru Block; coloured blue on plan.
0	0 6.7	
0	1 4.3	Parts Lot 2, D.P. 16360, being parts Section 19,
0	0 30.5 }	Tupurupuru Block; coloured orange on plan.
0	0 34.74	
0	2 24.5 }	Parts Lot 1, D.P. 16360, being parts Section 56,
1	0 25	Tupurupuru Block; coloured sepia on plan.
0	0 15	
0	1 12.4	
1	ິ0 33⋅15	Parts Section 56, Tupurupuru Block; coloured
0	0 11 64	orange on plan.
0	0 10.4	
0	0 10.55	

0 0 13·15 Part D.P. 12609, being part Section 56, Tupuru-puru Block; coloured blue on plan.
0 2 38 Part Lot 1, D.P. 6367, being part Sections 56 and 87, Tupurupuru Block; coloured orange on

plan.

7 55) Parts M.L. 3751, being parts Section 87B, Tupuru9 5 | puru Block; coloured sepia on plan.
11 | Parts M.L. 3751, being parts Section 87B, Tupuru11 8 | puru Block; coloured blue on plan.

As the same are more particularly delineated on the plan marked P.W.D. 158060 (S.O. 23485) deposited in the office of the Minister of Works at Wellington, and thereon coloured

as above mentioned.

Given under the hand of His Excellency the Governor-General, and issued under the Seal of New Zealand, this 9th day of February 1959. H. WATT, Minister of Works. [L.S.]

GOD SAVE THE QUEEN!

(P.W. 62/10/837/0; D.O. B/837/0)

Land Proclaimed as Road in Block III, Totaranui Survey District, Golden Bay County

COBHAM, Governor-General A PROCLAMATION

Pursuant to section 29 of the Public Works Amendment Act 1948, I, Charles John, Viscount Cobham, the Governor-General of New Zealand, hereby proclaim as road the land described in the Schedule hereto.

SCHEDULE

ALL those pieces of land in the Nelson Land District, situated in Block III, Totaranui Survey District, Nelson R.D., described as follows:

A. R. P. Being
0 0 30·1 Lot 3, D.P. 5531, part Section 17, Square 12;
coloured sepia on plan.
0 2 0 Part Section 17, Square 12; coloured orange on

plan.

As the same are more particularly delineated on the plan marked P.W.D. 157563 (S.O. 10048) deposited in the office of the Minister of Works at Wellington, and thereon coloured

Given under the hand of His Excellency the Governor-General, and issued under the Seal of New Zealand, this 17th day of February 1959.

H. WATT, Minister of Works.

GOD SAVE THE QUEEN!

(P.W. 42/560/1; D.O. 16/1088/0)

Land Proclaimed as Road in Blocks I, II, III, and IV, Hodder Survey District, Awatere County

COBHAM, Governor-General A PROCLAMATION

Pursuant to section 29 of the Public Works Amendment Act 1948, I, Charles John, Viscount Cobham, the Governor-General of New Zealand, hereby proclaim as road the land described in the Schedule hereto.

SCHEDULE

MARLBOROUGH LAND DISTRICT

ALL those pieces of land, situated in Blocks I, II, III, and IV, Hodder Survey District, Awatere R.D., described as follows:

Being

205 2 14 2 Part Awatere Shearing Reserve; coloured red on plan P.W.D. 158061. (S.O. 4321.)

90 1 0 Part Awatere Shearing Reserve; coloured red on plan P.W.D. 158062. (S.O. 4322.)

As the same are more particularly delineated on the plans marked and coloured as above mentioned, and deposited in the office of the Minister of Works at Wellington.

Given under the hand of His Excellency the Governor-General, and issued under the Seal of New Zealand, this 10th day of February 1959.

H. WATT, Minister of Works.

GOD SAVE THE QUEEN!

(P.W. 62/11/172/0; D.O. D/172/0)

Land Proclaimed as Road in Block I, Otama Survey District, and in Block LXVIII, Hokonui Survey District, Southland

COBHAM, Governor-General A PROCLAMATION

PURSUANT to section 29 of the Public Works Amendment Act 1948, I, Charles John, Viscount Cobham, the Governor-General of New Zealand, hereby proclaim as road the land described in the Schedule hereto.

SCHEDULE

SOUTHLAND LAND DISTRICT

ALL those pieces of land described as follows:

Being

4 2 24 Part Section 5, Block I, Otama Survey District; coloured orange on plan.
 0 0 22 Part Lot 1, D.P. 3754, being also part Section 8, Block I, Otama Survey District; coloured blue on plan.

0 2 7 Part Section 414 (D.P. 600), Block LXVIII, Hokonui Survey District; coloured orange on plan.
0 1 18 Part old bed of Mataura River, Block I, Otama Survey District, and Block LXVIII, Hokonui Survey District; coloured sepia on plan.

Southland R.D.

As the same are more particularly delineated on the plan marked P.W.D. 158079 (S.O. 6436) deposited in the office of the Minister of Works at Wellington, and thereon coloured as above mentioned.

Given under the hand of His Excellency the Governor-General, and issued under the Seal of New Zealand, this 13th day of February 1959.

H. WATT, Minister of Works. [L.S.]

GOD SAVE THE QUEEN!

(P.W. 62/18/618/0; D.O. 28/62/0)

Land Proclaimed as Road in Block I, Mataura Hundred and in Block XVI, Oteramika Hundred, Southland County

COBHAM, Governor-General A PROCLAMATION

Pursuant to section 29 of the Public Works Amendment Act 1948, I, Charles John, Viscount Cobham, the Governor-General of New Zealand, hereby proclaim as road the land described in the Schedule hereto.

SCHEDULE

SOUTHLAND LAND DISTRICT

ALL those pieces of land described as follows:

Being R. P.

Part Lot 4 (S.O. 4402), being also part Section 57, Block I, Mataura Hundred; coloured orange 0 23

on plan.

art Lot 1, D.P. 1164, being also part Section 12, Block XVI, Oteramika Hundred; coloured blue on plan. 0 23

Southland R.D.

As the same are more particularly delineated on plan marked P.W.D. 158125 (S.O. 6521) deposited in the office of the Minister of Works at Wellington, and thereon coloured as above mentioned.

Given under the hand of His Excellency the Governor-General, and issued under the Seal of New Zealand, this 13th day of February 1959.

H. WATT, Minister of Works.

GOD SAVE THE QUEEN!

(P.W. 47/1316; D.O. 18/767/57)

Land Proclaimed as Road, and Road Closed, in Block 1, Paekakariki Survey District, Hutt County

COBHAM, Governor-General A PROCLAMATION

PURSUANT to section 29 of the Public Works Amendment Act 1948, I, Charles John, Viscount Cobham, the Governor-General of New Zealand, hereby proclaim as road the land described in the First Schedule hereto; and also hereby proclaim as closed the road described in the Second Schedule hereto. hereto.

FIRST SCHEDULE

WELLINGTON LAND DISTRICT

Land Proclaimed as Road

ALL that piece of land containing 4.06 perches, situated in Block I, Paekakariki Survey District, Wellington R.D., being part Lot 1, Block I, D.P. 2397, being part Section 2, Wainui District; as the same is more particularly delineated on the plan marked P.W.D. 158144 (S.O. 24174) deposited in the office of the Minister of Works at Wellington, and thereon coloured sepia.

SECOND SCHEDULE

WELLINGTON LAND DISTRICT

Road Closed

ALL that piece of road containing 9.04 perches, situated in Block I, Paekakariki Survey District, Wellington R.D., adjoining or passing through part Lot 1, Block I, D.P. 2397, being part Section 2, Wainui District; as the same is more particularly delineated on the plan marked P.W.D. 158144 (S.O. 24174) deposited in the office of the Minister of Works at Wellington, and thereon coloured green.

Given under the hand of His Excellency the Governor-General, and issued under the Seal of New Zealand, this 9th day of February 1959.

[L.S.]

H. WATT, Minister of Works.

GOD SAVE THE QUEEN!

(P.W. 41/762; D.O. 16/877)

Land Proclaimed as Road, and Road Closed, in Block XI, Wairoa Survey District, Manukau County

COBHAM, Governor-General A PROCLAMATION

PURSUANT to section 29 of the Public-Works Amendment Act 1948, I, Charles John, Viscount Cobham, the Governor-General of New Zealand, hereby proclaim as road the land described in the First Schedule hereto; and also hereby proclaim as closed the road described in the Second Schedule hereto. hereto.

FIRST SCHEDULE

NORTH AUCKLAND LAND DISTRICT

Land Proclaimed as Road

ALL that piece of land containing 11·2 perches, situated in Block XI, Wairoa Survey District, Auckland R.D., being part Lot 2, D.P. 21088, and being part Allotment 78, Parish of Hunua; as the same is more particularly delineated on the plan marked P.W.D. 158069 (S.O. 40293) deposited in the office of the Minister of Works at Wellington, and thereon coloured yellow.

SECOND SCHEDULE

NORTH AUCKLAND LAND DISTRICT

Road Closed

ALL those pieces of road situated in Block XI, Wairoa Survey District, Auckland R.D., described as follows:

Adjoining

0 11·1 Lot 1, D.P. 21088, being part Allotment 22,
Parish of Hunua; coloured green on plan.
0 11·3 Part Lot 2, D.P. 21088, being part Allotments 22
and 78, Parish of Hunua; coloured green, edged

green, on plan.

0 0 11·2 Lot 1, D.P. 44473, being part Allotment 78,
Parish of Hunua; coloured green on plan.

As the same are more particularly delineated on the plan marked P.W.D. 158069 (S.O. 40293) deposited in the office of the Minister of Works at Wellington, and thereon coloured as above mentioned.

Given under the hand of His Excellency the Governor-General, and issued under the Seal of New Zealand, this 9th day of February 1959.

H. WATT, Minister of Works.

GOD SAVE THE QUEEN!

(P.W. 34/2376; D.O. 15/6/0)

Road Closed in Block V, Mangonui Survey District, Mangonui County

COBHAM, Governor-General A PROCLAMATION

PURSUANT to section 29 of the Public Works Amendment Act 1948, I, Charles John, Viscount Cobham, the Governor-General of New Zealand, hereby proclaim as closed the road described in the Schedule hereto.

SCHEDULE

NORTH AUCKLAND LAND DISTRICT

ALL that piece of road containing 16 perches, situated in Block V, Mangonui Survey District, Auckland R.D., and adjoining Allotment 266, Town of Mangonui; as the same is more particularly delineated on the plan marked P.W.D. 158065 (S.O. 39031) deposited in the office of the Minister of Works at Wellington, and thereon coloured green.

Given under the hand of His Excellency the Governor-General, and issued under the Seal of New Zealand, this 9th day of February 1959.

H. WATT, Minister of Works.

GOD SAVE THE QUEEN!

(P.W. 33/2135; D.O. 50/15/10/0)

Road Closed in Block XIV, Ruakaka Survey District, Whangarei County

COBHAM, Governor-General A PROCLAMATION

PURSUANT to section 29 of the Public Works Amendment Act 1948, I, Charles John, Viscount Cobham, the Governor-General of New Zealand, hereby proclaim as closed the road described in the Schedule hereto.

SCHEDULE

NORTH AUCKLAND LAND DISTRICT

ALL that piece of road containing 3 acres 3 roods 16.2 perches, situated in Block XIV, Ruakaka Survey District, Auckland R.D., adjoining or passing through Allotment 81, Parish of Ruakaka, part Allotment 143, Parish of Waipu, and Crown land; as the same is more particularly delineated on the plan marked P.W.D. 158140 (S.O. 40915) deposited in the office of the Minister of Works at Wellington, and thereon coloured green.

Given under the hand of His Excellency the Governor-General, and issued under the Seal of New Zealand, this 9th day of February 1959.

H. WATT, Minister of Works. [L.S.]

GOD SAVE THE QUEEN!

(P.W. 33/1985; D.O. 50/15/11/0)

Street Closed in the Borough of Wairoa and Added to Land Held for a Public School

COBHAM, Governor-General A PROCLAMATION

PURSUANT to section 29 of the Public Works Amendment Act 1948, I, Charles John, Viscount Cobham, the Governor-General of New Zealand, hereby proclaim and declare that the street described in the First Schedule hereto is hereby closed and added to the land now held for a public school described in the Schedule hereto. described in the Schedule hereto.

FIRST SCHEDULE

ALL that piece of street in the Hawke's Bay Land District containing 30 67 perches, situated in the Borough of Wairoa, Hawke's Bay R.D., and adjoining or passing through Suburban Sections 28 and 62, Class No. 2, Town of Clyde, and Lot 44, and part Lot 45, D.P. 3355, part Suburban Section 15, Class No. 2, Town of Clyde; as the same is more particularly delineated on the plan marked P.W.D. 156395 (S.O. 3056) deposited in the office of the Minister of Works at Wellington, and thereon coloured green. ton, and thereon coloured green.

SECOND SCHEDULE

LAND HELD FOR A PUBLIC SCHOOL

ALL that piece of land in the Hawke's Bay Land District containing 1 rood 7·3 perches, situated in the Borough of Wairoa, Hawke's Bay R.D., and being Lot 44, and parts Lots 43 and 45, D.P. 3355, being part Suburban Section 15, Class No. 2, Town of Clyde; as the same is more particularly delineated on the plan marked P.W.D. 156395 (S.O. 3056) deposited in the office of the Minister of Works at Wellington, and thereon coloured blue. and thereon coloured blue.

Given under the hand of His Excellency the Governor-General, and issued under the Seal of New Zealand, this 12th day of February 1959.

[L.S.]

H. WATT, Minister of Works.

GOD SAVE THE QUEEN!

(P.W. 31/716; D.O. 13/22/4/1)

Declaring Land in a Roadway Laid Out in Block X, Kidnapper Survey District, to be Road

COBHAM, Governor-General A PROCLAMATION

PURSUANT to section 421 of the Maori Affairs Act 1953, I, Charles John, Viscount Cobham, the Governor-General of New Zealand, hereby declare the land described in the Schedule hereto and comprised in a roadway laid out by the Maori Land Court by an order dated the 25th day of May 1939 to be

SCHEDULE

SCHEDULE

All that piece of roadway in the Hawke's Bay Land District, situated in Block X, Kidnapper Survey District, Hawke's Bay R.D., and being 1 chain wide over Waimarama 34 5 Section 24, Waimarama 34 5 Section 18, and Waimarama 35 Section 18 Blocks, commencing at the junction of the Hastings-Waimarama Main Highway and the boundary between the said Sections 24 and 14; thence in a south-easterly direction along that boundary for a width of 50 links on each side to a point 1 chain beyond the western boundary of the said Section 18; and thence continuing in a southerly direction for a width of 1 chain along the eastern side of the western boundary of the said Section 18 to its junction with the northern boundary of Waimarama 34 68 Section 64 Block; and the whole roadway being registered in the Land Transfer Office at Napier under No. 114246 and also shown on Plan No. 1778 in the Lands and Survey Office at Napier.

Given under the hand of His Excellency the Governor-General, and issued under the Seal of New Zealand, this 10th day of February 1959.

[L.S.]

H. WATT, Minister of Works.

GOD SAVE THE QUEEN!

(P.W. 40/42; D.O. 25/527/4)

Crown Land Set Apart as Permanent State Forest Land

COBHAM, Governor-General A PROCLAMATION

Pursuant to section 18 of the Forests Act 1949, I, Charles John, Viscount Cobham, the Governor-General of New Zealand, hereby set apart the Crown land described in the Schedule hereto as permanent State forest land.

SCHEDULE

NORTH AUCKLAND LAND DISTRICT—AUCKLAND CONSERVANCY Sections 3 and 10, Block IV, Waipu Survey District, situated in Whangarei County: Area, 455 acres and 30 perches, more or less. Shown on plan No. 11/19 deposited in the Head Office of the New Zealand Forest Service at Wellington, and thereon bordered red. (S.O. Plan 26533.)

Given under the hand of His Excellency the Governor-General, and issued under the Seal of New Zealand, this 12th day of February 1959.

[L.S.]

E. T. TIRIKATENE, Minister of Forests.

GOD SAVE THE QUEEN!

(F.S. 6/1/25)

Additional Land at Kaiteratahi Taken for the Purposes of the Gisborne-Karaka Railway

COBHAM, Governor-General A PROCLAMATION

Pursuant to the Public Works Act 1928, I, Charles John, Viscount Cobham, the Governor-General of New Zealand, hereby proclaim and declare that the Crown land described in the Schedule hereto is hereby taken for the purposes of the Gisborne-Karaka Railway.

SCHEDULE

APPROXIMATE area of the piece of additional land taken: 10.79 perches.

10.79 perches.

Being closed road, adjoining railway reserve.

Situated in Block IX, Waimata Survey District, Cook County. (S.O. 4104.)

In the Gisborne Land District; as the same is more particularly delineated on the plan marked L.O. 6663 deposited in the office of the Minister of Railways at Wellington, and thereon coloured green.

Given under the hand of His Excellency the Governor-General, and issued under the Seal of New Zealand, this 13th day of February 1959.

M. MOOHAN, Minister of Railways.

GOD SAVE THE QUEEN!

(L.O. 18026/13)

Variation of a Partial Revocation of Order in Council Vesting Land Owned by Maoris in the Maori Trustee for Non-payment of Rates

COBHAM, Governor-General ORDER IN COUNCIL

At the Government Buildings at Wellington this 11th day of February 1959

Present:
THE RIGHT HON. W. NASH PRESIDING IN COUNCIL

PURSUANT to section 63 of the Maori Purposes Act 1931, His Excellency the Governor-General, acting by and with the advice and consent of the Executive Council, hereby varies the Order in Council made on 17 September 1958, and published in the Gazette, 25 September 1958, page 1279, by excluding from Part II of the Schedule thereto the land described as Otaki Town Section 164 (part).

T. J. SHERRARD, Clerk of the Executive Council. (M.A. 20/1/37)

Consenting to Raising of Loans by Certain Local Authorities

COBHAM, Governor-General ORDER IN COUNCIL

At the Government Buildings at Wellington this 4th day of February 1959

Present:

THE RIGHT HON. W. NASH PRESIDING IN COUNCIL

Pursuant to the Local Authorities Loans Act 1956, His Excellency the Governor-General, acting by and with the advice and consent of the Executive Council, hereby consents to the borrowing by the local authorities mentioned in the Schedule hereto by way of loan of the whole or any part of the respective amounts specified in that Schedule.

SCHEDULE

Local Authority and Name of Loan Consented to 50,000 4,500 £40,000 10,000 Waitaki County Council: Kurow Water Supply Loan 1958

14,000

T. J. SHERRARD, Clerk of the Executive Council.

Amount

Consenting to Raising of Loans by Certain Local Authorities

COBHAM, Governor-General ORDER IN COUNCIL

At the Government Buildings at Wellington this 11th day of February 1959

Present:

THE RIGHT HON. W. NASH PRESIDING IN COUNCIL

PURSUANT to the Local Authorities Loans Act 1956, His Excellency the Governor-General, acting by and with the advice and consent of the Executive Council, hereby consents to the borrowing by the local authorities mentioned in the Schedule hereto by way of loan of the whole or any part of the respective amounts specified in that Schedule.

SCHEDULE

	Amount
Local Authority and Name of Loan	Consented to
·	£
Amuri County Council: Worker's Dwelling Loan	n ·
1050	2.000
Clifton County Council: Worker's Housing Loan	n
1070	10 000
Howick Borough Council: Streets Reconstruction	10,000
I opp 1050	36.800
	., 20,800
One Tree Hill Borough Council: Pensioners	10.000
Flats Loan 1958 Otorohanga Borough Council: Water Supply	12,300
Otorohanga Borough Council: Water Supply	у
Reticulation Loan 1938	16,000
Papatoetoe Borough Council: Stormwater Drainage	
Loan 1958, £58,000	29,000
Tauranga Electric Power Board: Electrica	1
Extension Loan 1959	100,000
Upper Hutt Fire Board: Fire Station and	i
Dwellings Loan 1958, £65,000	
Waikato Hospital Board: Hospital Works Loan	1
1957, £500,000	200,000
Wellington City Council: Sewerage Loan 1958	
£300,000 500000000000000000000000000	
T. J. SHERRARD, Clerk of the Execut	ive Council.

Authorising Secondary Uses of Land in the Borough of Alexandra, and Block I, Fraser Survey District, and Vesting the Control and Management Thereof in the Alexandra Lakeside Domain Board

COBHAM, Governor-General ORDER IN COUNCIL

At the Government House at Wellington this 18th day of February 1959

Present:

HIS EXCELLENCY THE GOVERNOR-GENERAL IN COUNCIL

PURSUANT to section 37 of the Public Works Amendment Act 1948, His Excellency the Governor-General, acting by and with the advice and consent of the Executive Council, hereby makes the following order.

ORDER

(a) The land described in the Schedule hereto, being land held primarily for the development of water power (Roxburgh Power Scheme), is hereby authorised to be applied also for recreation purposes which shall be secondary uses of the

(b) Part III of the Reserves and Domains Act 1953 shall apply to the said land.
(c) The control and management of the said land is hereby vested in the Alexandra Lakeside Domain Board.

SCHEDULE

OTAGO LAND DISTRICT

ALL those pieces of land described as follows:

Situated in the Borough of Alexandra:

A. R. P. Being

Formerly closed street adjoining part Section 6, Block XVII, and Crown land.
Formerly Crown land, Block I.
Part Section 6, Block XVII.
Part Section 4, Block XLII.
Section 6, Block XLII.
Formerly Crown land, Block XLII.
Formerly Crown land. 0 1 18

0 34 1 23·6 3 34·8 1 20 2 37

0

Situated in the Fraser Survey District:

Being R. P. 1 0 Formerly Crown land, Block I.

As the same are more particularly delineated on the plan marked P.W.D. 157999 (S.O. 12640) deposited in the office of the Minister of Works at Wellington, and thereon edged red.

T. J. SHERRARD, Clerk of the Executive Council. (P.W. 50/908; D.O. 92/12/47/6)

Constituting Winton Secondary Urban Fire District as Urban Fire District

COBHAM, Governor-General ORDER IN COUNCIL

At the Government Buildings at Wellington this 11th day of February 1959

Present:

THE RIGHT HON. W. NASH PRESIDING IN COUNCIL

Pursuant to the Fire Services Act 1949, His Excellency the Governor-General, acting by and with the advice and consent of the Executive Council, hereby declares the Winton Secondary Urban Fire District to be an urban fire district by the name of the Winton Urban Fire District.

T. J. SHERRARD, Clerk of the Executive Council.

Authorising the Purchase by the Westland Electric Power Board of the Whole of the Shares in Kanieri Electric Ltd.

COBHAM, Governor-General ORDER IN COUNCIL

At the Government House at Wellington this 18th day of February 1959

Present:

HIS EXCELLENCY THE GOVERNOR-GENERAL IN COUNCIL PURSUANT to section 76 of the Electric Power Boards Act 1925, His Excellency the Governor-General, acting by and with the advice and consent of the Executive Council, hereby authorises the purchase by the Westland Electric Power Board from Plymouth Holdings Ltd. of the whole of the shares in Kanieri Electric Ltd., on the terms and conditions set forth in an agreement dated the 15th day of January 1959, and made between the said Board and Plymouth Holdings Ltd., a copy whereof has been deposited in the office of the New Zealand Electricity Department at Wellington.

T. J. SHERRARD, Clerk of the Executive Council. (N.Z.E.D. 10/63/1)

Authorising the Auckland Harbour Bridge Authority to Lay and Use Certain Electric Lines in the Borough of Northcote

COBHAM, Governor-General ORDER IN COUNCIL

At the Government Buildings at Wellington this 4th day of February 1959

Present:

THE RIGHT HON. W. NASH PRESIDING IN COUNCIL

PURSUANT to the Public Works Act 1928, His Excellency the Governor-General, acting by and with the advice and consent of the Executive Council, hereby authorises the Auckland Harbour Bridge Authority (hereinafter with its successors and assigns referred to as the licensee), subject to the conditions hereinafter set forth, to lay, construct, put up, place, and use the electric lines described in the Schedule hereto.

CONDITIONS

IMPLIED CONDITIONS

1. The conditions directed to be implied in all licences by the Electrical Supply Regulations 1935 and the Electrical Wiring Regulations 1935 shall be incorporated in and shall form part of this licence, except in so far as the same may be inconsistent with the provisions hereof.

LICENCE SUBJECT TO REGULATIONS

2. The licence hereby conferred is subject to compliance by the licensee with the Electrical Supply Regulations 1935, the Electrical Wiring Regulations 1935, the Radio Interference Regulations 1958, and with all regulations hereafter made in amendment thereof or in substitution therefor respectively.

SYSTEM OF SUPPLY

3. The system of supply shall be as described in paragraphs (a) and (f) of regulation 21-01 of the Electrical Supply Regulations 1935.

DURATION OF LICENCE

4. Unless sooner lawfully determined this licence shall continue in force until the 31st day of March 1979.

SCHEDULE

UNDERGROUND cables for the supply of electrical energy by the systems of supply hereinbefore described, commencing from the main switchboard on the licensee's premises adjoining the toll plaza of the Auckland Harbour Bridge at Northcote and proceeding to and across Tennyson Street and thence in a generally southerly direction along the northern approach of the said bridge to a point opposite the intersection of

Princes Street and King Street, thence westerly to that inter-Princes Street and King Street, thence westerly to that intersection and generally southerly along the eastern side of Princes Street to a point where that street meets the aforementioned approach, and thence along and under that approach to a switchboard at the north anchorage of the said bridge.

All being situated in the borough of Northcote. The said lines being more particularly shown by means of red lines on the plan marked N.Z.E.D. 501 deposited in the office of the New Zealand Electricity Department at Wellington.

T. J. SHERRARD, Clerk of the Executive Council. (N.Z.E.D. 11/20/2982)

The Department of Tourist and Health Resorts Electric Lines Licence 1959

COBHAM, Governor-General ORDER IN COUNCIL

At the Government Buildings at Wellington this 11th day of February 1959

Present:

THE RIGHT HON. W. NASH PRESIDING IN COUNCIL

PURSUANT to the Public Works Act 1928, His Excellency the Governor-General, acting by and with the advice and consent of the Executive Council, hereby makes the following order.

LICENCE

1. This order may be cited as the Department of Tourist and Health Resorts Electric Lines Licence 1959.

2. Subject to the conditions hereinafter set forth, the Department of Tourist and Health Resorts, as incorporated under the Rotorua Borough Act 1922 (hereinafter referred to as the licensee) is hereby authorised to lay, construct, put up, place, and use electric lines within the area of supply described in the First Schedule hereto.

3. The conditions directed to be implied in all licences by

described in the First Schedule hereto.

3. The conditions directed to be implied in all licences by the Electrical Supply Regulations 1935 and the Electrical Wiring Regulations 1935 shall be incorporated herein and shall form part of this licence, except in so far as they may be inconsistent with the provisions of this licence.

4. The licence hereby conferred is subject to compliance by the licensee with the Electrical Supply Regulations 1935, the Electrical Wiring Regulations 1935, the Radio Interference Regulations 1958, and with all regulations made in amendment thereof or in substitution therefor, except in so far as they may be inconsistent with the provisions of this licence.

5. The systems of supply shall be as described in paragraphs (a), (b), (c), (d), (e), and (f) of regulation 21-01 of the Electrical Supply Regulations 1935.

6. This licence shall, unless it is sooner lawfully determined, continue in force until the 31st day of October 1973.

7. The Orders in Council specified in the Second Schedule hereto, authorising the licensee to erect and use electric lines are hereby revolved.

hereto, authorising the licensee to erect and use electric lines, are hereby revoked.

FIRST SCHEDULE

AREA OF SUPPLY

AREA OF SUPPLY

All that area in the Counties of Matamata, Rotorua, Taupo, Tauranga, and Whakatane, and the Borough of Rotorua, in the South Auckland Land District, bounded by a line commencing at a point in Block II, Rotorua Survey District, being the intersection of the eastern boundary of the Matamata County as described in Gazette No. 15 of the 16th day of March 1950, page 277, with the northern boundary of Taumata No. 3a 1B Block, and running easterly along the southern boundary of the Tauranga County as described in Gazette No. 48 of the 5th day of August 1954, page 1266, to and along the western boundary of Block I, Rotoma Survey District, to the south-western corner of that Block I; thence along a right line running due east to and southerly Survey District, to the south-western corner of that Block I; thence along a right line running due east to and southerly along the eastern boundary of the State Forest in Blocks II and VI, Rotoma Survey District, set apart by Gazette, 1938, page 1687 (formerly Hannon's Road), and along a right line across Pongakawa Valley Road to the northernmost corner of Section 8, Block VI aforesaid; thence along the generally south-western side of Pongakawa Valley Road aforesaid to and along the north-eastern and eastern boundaries of part Potoiti No. 10 Block crossing the intervening public roads south-western side of Pongakawa Valley Road aforesaid to and along the north-eastern and eastern boundaries of part Rotoiti No. 10 Block, crossing the intervening public roads, to and along the shores of Lake Rotoma to and along the southern boundaries of Block VI aforesaid and Block VII, Rotoma Survey District, to and again southerly along the western boundary of the Whakatane County as described in Gazette No. 37 of the 9th day of May 1957, page 808, to the southern boundary of Block VII, Ruawahia Survey District; thence along a right line to the north-eastern corner of Block XV of that Survey District and along another right line to the easternmost corner of Pokohu C No. 1 Block; thence along the south-eastern boundary of that C No. 1 Block to and along the northern and eastern boundaries of the land uplifted from State forest by, and four-teenthly described in subsection (2) of section 29 of the Reserves and Other Lands Disposal Act 1953, and shown on S.O. Plan 35574, and along a right line being the lastmentioned boundary produced to the middle of the Ngatama-wahine Stream; thence up the middle of that stream to its intersection with a right line between Trig. Station Te Rere, on the southern boundary of Block II, Kaingaroa Survey District, and the north-eastern corner of Section 1, Block IX, Kaingaroa Survey District, and again southerly along that right line to and along the eastern boundary of that Section 1 and the eastern boundary of Section 1, Block XIII, Kaingaroa Survey District, to and along the north-eastern, and south-eastern boundaries of part Lot 4, the northern, north-eastern, and south-eastern boundaries of part Lot 3, the said lots all being shown on D.P. 20886, and being parts Kaingaroa No. Ia North Block, and along the south-western boundaries of Paeroa East No. 3c and part No. 3a Blocks, to and again southerly along the generally northern boundary of the Taupo County as described in Gazette No. 15 of the 16th day of March 1950, page 277, to the northern boundary of Block XI, Takapau Survey District; thence generally westerly along the northern boundaries of Blocks XI aforesaid X, and IX of the said Survey District, to and up the middle of the Waikato River, to and along the eastern boundaries of Blocks XI and Along the east of the confluence of the Kowaimouku and Otawheta Streams in Block VII, Tatua Survey District, thence along a right line running due west to the confluence of the said two streams, and down the middle of the Orakonui Stream to a point in line with the southern boundary of Tahorakuri No. 3 Block; thence along another right line to and along that southern boundary to and along the south-eastern, south-western, and western boundaries of Tahorakuri No. 3 Block; and western boundaries of Tahorakuri No. 4 Block and along the south-western and western boundaries of Tutukau West B Block, to and along the south-western and western boundary of Tatua East No. 2 Block and along the south-western boundary of Tatua East No. 2 Block, and a right line being that boundary produced to the western boundaries of Tutukau Kest B Block, to and along the south-western and western boundaries of Tutukau Survey District, to the eastern boundary of Tatua East No. 2 Block, and a right line being that boundary produced to the wes District, and the north-eastern corner of Section 1, Block IX, commencement.

As the said area is shown outlined in orange on the plan marked S.H.D. 497 deposited in the office of the New Zealand Electricity Department at Wellington.

SECOND SCHEDULE

ORDERS IN COUNCIL REVOKED

	Dated	Gazette Reference
31	October 1931	5 November 1931, page 3099
23		5 July 1935, page 2033
23		1 October 1936, page 1809
15		6 October 1941, page 3240
17		5 January 1953, page 19
25	May 1955	6 May 1955, page 849
4	July 1956	5 July 1956, page 882

T. J. SHERRARD, Clerk of the Executive Council. (N.Z.E.D. 10/88/1)

The Raetihi Borough Council Water Power and Electric Lines Licence 1959

COBHAM, Governor-General ORDER IN COUNCIL

At the Government Buildings at Wellington this 11th day of February 1959

Present:

THE RIGHT HON. W. NASH PRESIDING IN COUNCIL

PURSUANT to the Public Works Act 1928, His Excellency the Governor-General, acting by and with the advice and consent of the Executive Council, hereby makes the following order.

LICENCE

1. This order may be cited as the Raetihi Borough Council

Water Power and Electric Lines Licence 1959.
2. Subject to the conditions hereinafter set forth, the Raetihi Borough Council (hereinafter referred to as the Raetini Borough Council (hereinafter referred to as the licensee) is hereby granted a licence to obstruct, impound, or divert the waters of the Makotuku, Makara, Makaraiti, Orautaha, and Mangaone Streams, situated in the Waimarino County, and to take and use therefrom for the purpose hereinafter set forth streams of water not exceeding 4, 5, 1, 4, and 3 cubic feet per second respectively, and also to take the whole of the water from an unnamed tributary of the said Mangaone Stream and to lay, construct, put up, place, and use the electrical lines described in the First Schedule

3. The conditions directed to be implied in all licences by the Water Power Regulations 1934 and the Electrical Supply Regulations 1935 shall be incorporated herein and shall form

Regulations 1935 shall be incorporated herein and shall form part of this licence, except in so far as they may be inconsistent with the provisions of this licence.

4. This licence is issued under the Water Power Regulations 1934, and is subject thereto, and to the Electrical Supply Regulations 1935, the Electrical Wiring Regulations 1935, the Radio Interference Regulations 1958, and to all Regulations made in amendment thereof or in substitution therefor, except in so far as they may be inconsistent with the provisions of this licence. visions of this licence.

5. Water shall be taken as aforesaid from:

5. Water shall be taken as aforesaid from:

(a) The Makotuku Stream at a point in or adjoining Sections
9 or 14, Block III, Makotuku Survey District.
(b) The Makara Stream at a point in Section 3, Block III, Makotuku Survey District.
(c) The Makaraiti Stream at a point in Section 8, Block III, Mokotuku Survey District.
(d) The Orautoha Stream at a point in Section 12, Block XV, Manganui Survey District.
(e) The Mangaone Stream at a point in Section 8, Block II, Makotuku Survey District.
(f) An unnamed stream, being a tributary of the Mangaone Stream, in Section 9, Block II, Makotuku Survey District. District.

All as indicated on the plan marked N.Z.E.D. 505 deposited the office of the New Zealand Electricity Department at

Wellington.
6. The licensee is hereby authorised, subject to the conditions hereof, to construct, maintain, and use the works described in the Second Schedule hereto, the positions of the said works being indicated on the said plan N.Z.E.D. 505.
7. The systems of supply shall be as described in paragraphs (a), (b), (c), (d), (e), (f), and (h) of regulation 21-01 of the Electrical Supply Regulations 1935.
8. For the purpose of assessing the rental or annual sum payable in respect of this licence, the maximum generating capacity of the plant at the commencement of this licence is 376 kilowatts.

9. Nothing in this licence shall of itself be deemed to

9. Nothing in this licence shall of itself be deemed to confer upon the licensee any right to water.

10. This licence shall, unless sooner lawfully determined, continue in force until the 31st day of March 1980.

11. The Orders in Council specified in the Third Schedule hereto authorising the licensee to use water for the purpose of generating electricity and to erect and use electric lines are hereby revoked.

FIRST SCHEDULE

ELECTRIC LINES

LINES for the transmission and supply of electrical energy within the Borough of Raetihi and part of the Waimarino County, being Blocks X, XIII, XIV, XV, and XVI, Manganui Survey District, and Blocks I, II, V, VI, VII, IX, X, XI, XIII, XIV, XV, XVI, and portions of Blocks III, IV, VIII, and XII, Makotuku Survey District. As the said area is more particularly delineated on the plan marked N.Z.E.D. 504 deposited in the office of the New Zealand Electricity Department at Wellington and thereon outlined in red. ment at Wellington, and thereon outlined in red.

SECOND SCHEDULE

GENERAL DESCRIPTION OF GENERATING WORKS

GENERAL DESCRIPTION OF GENERATING WORKS

(a) Headworks, consisting of dams, weirs, and necessary intakes on the Makotuku, Makara, and Makaraiti Streams, and on an unnamed tributary of the Mangaone Stream.

(b) Water races connecting the said intakes leading in a westerly direction and discharging into a forebay.

(c) A low pressure 24 in. pipeline leading from the said forebay to a surge chamber and a high pressure 21 in. pipeline leading thence to the powerhouse hereinafter mentioned giving a static head of 380 feet.

(d) A powerhouse with Pelton Wheels and all necessary equipment for generating electricity.

(e) A tail race leading from the powerhouse aforesaid to the Orautoha Stream.

(f) A diversion weir and tunnel in Section 6, Block II, Makotuku Survey District, between the Orautoha and Makaraiti Streams.

THIRD SCHEDULE

ORDERS IN COUNCIL REVOKED

Date of Order	Gazette Reference
19 March 1917	22 March 1917.
	12 January 1922.
	23 October 1924.
	14 April 1927, page 939.
	26 April 1929, page 1049.
	27 March 1930, page 850.
14 December 1955	15 December 1955, page 1983.

T. J. SHERRARD. Clerk of the Executive Council. (N.Z.E.D. 10/84/1)

The Horowhenua Electric Power Board Electric Lines Licence 1959

COBHAM, Governor-General ORDER IN COUNCIL

At the Government Buildings at Wellington this 4th day of February 1959

Present:

THE RIGHT HON. W. NASH PRESIDING IN COUNCIL

PURSUANT to the Public Works Act 1928 and the Electric Power Boards Act 1925, His Excellency the Governor-General, acting by and with the advice and consent of the Executive Council, hereby makes the following order.

LICENCE

LICENCE

1. This order may be cited as the Horowhenua Electric Power Board Electric Lines Licence 1959.

2. Subject to the conditions hereinafter set forth, the Horowhenua Electric Power Board (hereinafter referred to as the licensee) is hereby authorised to lay, construct, put up, place, and use electric lines, and to construct electric works within the area of supply described in the Schedule hereto.

3. The conditions directed to be implied in all licences by the Electrical Supply Regulations 1935 and the Electrical Wiring Regulations 1935 shall be incorporated herein and shall form part of this licence, except in so far as they may be inconsistent with the provisions of this licence.

4. The licence hereby conferred is subject to compliance by the licensee with the Electrical Supply Regulations 1935, the Electrical Wiring Regulations 1935, the Radio Interference Regulations 1958, and with all regulations made in amendment thereof or in substitution therefor, except in so far as they may be inconsistent with the provisions of this licence: Provided that the licensee shall not by virtue of this clause be required, except in the normal course of alteration, repair, or maintenance, to reconstruct in conformity with the regulations hereinbefore mentioned any existing electric line. clause be required, except in the normal course of alteration, repair, or maintenance, to reconstruct in conformity with the regulations hereinbefore mentioned, any existing electric line or work which conformed to the regulations in force at the time of the construction thereof, and has not become a hazardous line as described in the Electrical Supply Regulations 1935.

5. The systems of supply shall be as described in paragraphs (a), (b), (c), (d), (e), (f), and (h) of regulation 21-01 of the Electrical Supply Regulations 1935.

6. This licence shall, unless it is sooner lawfully determined, continue in force until the 4th day of December 1964.

7. The Order in Council dated the 4th day of December 1922 and published in the Gazette on the 7th day of the same month authorising the licensee to use electric lines is hereby revoked.

revoked.

SCHEDULE

AREA OF SUPPLY

THE Horowhenua Electric Power District, as defined in the Schedule to the Proclamation dated the 29th day of November 1921, and published in the *Gazette* on the 1st day of December 1921.

T. J. SHERRARD, Clerk of the Executive Council. (N.Z.E.D. 10/34/1)

The Ashburton Electric Power and Gas Board Electric Lines Licence 1959

COBHAM, Governor-General ORDER IN COUNCIL

At the Government Buildings at Wellington this 4th day of February 1959

Present:

THE RIGHT HON. W. NASH PRESIDING IN COUNCIL PURSUANT to the Public Works Act 1928 and the Electric Power Boards Act 1925, His Excellency the Governor-General, acting by and with the advice and consent of the Executive Council, hereby makes the following order.

LICENCE

1. This order may be cited as the Ashburton Electric Power and Gas Board Electric Lines Licence 1959.

2. Subject to the conditions hereinafter set forth, the Ashburton Electric Power and Gas Board (hereinafter referred to as the licensee) is hereby authorised to lay, construct, put up, place, and use electric lines, and to construct electric works within the area of supply described in the First Schedule hereto.

3. The conditions directed to be implied in all licences by the Electrical Supply Regulations 1935 and the Electrical

Wiring Regulations 1935 shall be incorporated herein and shall form part of this licence, except in so far as they may be inconsistent with the provisions of this licence.

4. The licence hereby conferred is subject to compliance by the licensee with the Electrical Supply Regulations 1935, the Electrical Wiring Regulations 1935, the Radio Interference Regulations 1958, and with all regulations made in amendment thereof or in substitution therefor, except in so far as they may be inconsistent with the provisions of this licence. Provided that the licensee shall not by virtue of this ciause be required, except in the normal course of alteration, repair, or maintenance, to reconstruct in conformity with the regube required, except in the normal course of alteration, repair, or maintenance, to reconstruct in conformity with the regulations hereinbefore mentioned, any existing electric line or work which conformed to the regulations in force at the time of the construction thereof, and has not become a hazardous line as described in the Electrical Supply Regulations 1935.

5. The systems of supply shall be as described in paragraphs (a), (b), (c), (d), (e), (f), and (h) of regulation 21-01 of the Electrical Supply Regulations 1935.

6. This licence shall, unless it is sooner lawfully determined, continue in force until the 7th day of June 1965.

7. The Orders in Council specified in the Second Schedule hereto authorising the licensee to use electric lines are hereby revoked.

FIRST SCHEDULE

AREA OF SUPPLY

(a) The Ashburton Electric Power District as defined in the following Proclamations:

Date	Gazette Reference
14 November 1921	17 November 1921.
14 March 1938	17 March 1938, page 467.
	6 July 1950, page 858.
17 November 1950	23 November 1950, page 1999
12 January 1951	18 January 1951, page 35.
(b) The outer area of the	e Ashburton Electric Power Dis-

trict as at present constituted.

SECOND SCHEDULE

ORDERS IN COUNCIL REVOKED

Date	Gazette Reference
7 June 1923	14 June 1923.
31 March 1931	
5 July 1938	
10 April 1951	12 April 1951, page 489.
2 August 1950	7 July 1938. 3 August 1950, page 1528. 12 April 1951, page 489.

T. J. SHERRARD, Clerk of the Executive Council. (N.Z.E.D. 10/20/1)

Altering Bylaws of the Australasian Institute of Mining and Metallurgy

COBHAM, Governor-General ORDER IN COUNCIL

At the Government Buildings at Wellington this 4th day of February 1959

Present:
THE RIGHT HON. W. NASH PRESIDING IN COUNCIL

PURSUANT to paragraph 15 of the Royal Charter granted to the Australasian Institute of Mining and Metallurgy (Incorporated) by Her Majesty the Queen at Westminster on 16 September 1955, His Excellency the Governor-General, acting by and with the advice and consent of the Executive Council, hereby approves the alteration to bylaws 32 and 79 of the said Institute made in Melbourne in the State of Victoria at an extraordinary general meeting specially called for the purpose and held on the 27th day of October 1958.

T. J. SHERRARD, Clerk of the Executive Council. (Mines 15/48)

Board Appointed to Have Control of Lake Rotoiti Scenic Reserves

COBHAM, Governor-General

PURSUANT to sections 18, 19, and 20 of the Maori Purposes Act 1931 and the Reserves and Domains Act 1953, His Excellency the Governor-General hereby appoints

The Commissioner of Crown Lands for the South Auckland

Hokohinu Horne,
Bertram Kingi,
Te Mapu o Te Rangi Morehu,
Rotarangihoro Taiatini, and
Marukore Hohepa te Wao

Land District, ex officio, The District Manager, Tourist Bureau, Rotorua, ex officio,

to be a special Board by the name of the Lake Rotoiti Scenic Board to have control of the reserves described in the Schedule hereto, subject to the provisions of the Reserves and Domains Act 1953, as scenic reserves.

SCHEDULE

SOUTH AUCKLAND LAND DISTRICT—LAKE ROTOITI SCENIC RESERVES

(a) Hongi's Track Reserves, being parts Rotoiti Nos. 6 and 7 and part Te Tautara Blocks, situated in Block IX, Rotoma Survey District: Total area, 126 acres 1 rood 35 perches, more or less. Taken for the Preservation of Scenery by Gazette 1911, page 2043. (S.O. Plan 15079.) Subject to Proclamation No. 9792 defining the middle line of a road. (b) Lake Rotoiti Scenic Reserves, being Rotoiti Nos. 3H, 31, and 3J Blocks, Motumauri and Pateko Islands, Oremu and Tihiranga Urupa Blocks, part Paehinahina Nos. 1 and 3 Blocks, part Waione No. 3B Block, parts Rotoiti Nos. 1, 2, 3w, 4, 5A, 5B, parts Nos. 6 and 7A, parts Lot 2 Nos. 6 and 7C, parts Kuharua Block and parts Paehinahina No. 2 Block, situated in Blocks V and IX, Rotoma Survey District, and Blocks VII, VIII, XI, and XII, Rotoiti Survey District; Total area, 1,033 acres 3 roods 37.6 perches, more or less. Proclaimed scenic reserves by Gazette 1921, page 887. (S.O. Plans 21320³, 21320

Plan 37986.)

As witness the hand of His Excellency the Governor-General this 9th day of February 1959.

R. BOORD, for the Minister of Lands. (L. and S. H.O. 4/215; D.O. 13/24/1)

Notice of Intention to Issue a Proclamation Vesting Land in the Town of Naseby in Her Majesty the Queen as Crown Land Subject to the Land Act 1948

COBHAM, Governor-General

Pursuant to section 11 of the Reserves and Other Lands Disposal Act 1955, I, Charles John, Viscount Cobham, the Governor-General of New Zealand, hereby give notice that it is my intention, after the expiration of three months from the date hereof, to issue a Proclamation declaring the lands described in the Schedule hereto to be vested in Her Majesty as Crown land subject to the Land Act 1948.

Plans showing these lands are deposited in the offices of the Town Clark, Negely, the Commissioner of Crown Lands Dynadia.

Plans showing these lands are deposited in the offices of the Town Clerk, Naseby, the Commissioner of Crown Lands, Dunedin, and the Head Office, Department of Lands and Survey, Wellington, where they may be inspected during office hours free of charge. Any objections to the proposal either in general terms or by the registered proprietor or licensee or any other person having any estate or interest in the lands specified in the Schedule hereto are to be made in writing addressed to the Commissioner of Crown Lands, Dunedin, on or before the 15th day of May 1959.

SCHEDULE

OTAGO LAND DISTRICT—BOROUGH OF NASEBY

Lands Vested in Her Majesty

					Certificate	of little	
Sections	Blocks		Are	a	(Otago Land	Registry)) Registered
		A.	R.	Р.	Volume	Folio	Proprietor
69	I	0	.0	8	214	60	Ida Bird
70 and 71	I	0	. 0	4	116	28	Mary Marslin
72	I	0	0	6	2	29	Mary Marslin
77	I	0	0	6	214	61	Ida Bird
111	I	0	0	5	214	62	Ida Bird
113	Ι.	0	0	6	47	34	Mary Marslin

All Town of Naseby.

As witness the hand of His Excellency the Governor-General this 7th day of February 1959.

C. F. SKINNER, Minister of Lands. (L. and S. H.O. 22/5093; D.O. 14/176/23)

Exempting Land in South Auckland Land District from Operation of Part III of the Coal Mines Act 1925

COBHAM, Governor-General

Pursuant to the Coal Mines Act 1925, His Excellency the Governor-General hereby gives the following notice.

NOTICE

THE land described in the Schedule is hereby exempted from the operation of Part III of the Coal Mines Act 1925.

SCHEDULE

PART Rangitoto-Tuhua 25, No. 18 2a, situated in Block XV, Pakaumanu Survey District: Area, 94 acres 2 roods, more or less, as shown on Lands and Survey Plan, S.O. Plan 31814: saving and excepting therefrom, without liability for compensation, all minerals within the meaning of the Land Act 1948 beneath the surface of the said land and reserving always, as an easement appurtenant to the said minerals, full power and authority to work, hew, and get the said minerals, together with the right to let down the surface of the said land if in the course of working pillar extraction causes subsidence, and together with rights of ingress, egress, and regress over and under the said land.

As witness the hand of His Excellency the Governor

As witness the hand of His Excellency the Governor-General this 24th day of January 1958.

F. HACKETT, Minister of Mines.

(Mines 6/4/84)

Appointments, Promotions, Transfers, Resignations, Retirements of Officers of the New Zealand Army Resignations.

Pursuant to section 16 of the New Zealand Army Act 1950, His Excellency the Governor-General has been pleased to approve of the following appointments, promotions, transfers, resignations, and retirements of officers of the New Zealand Army:

ROYAL REGIMENT OF N.Z. ARTILLERY

Regular Force

Lieutenant G. A. Hitchings to be Captain. Dated 9 Decem-

Captain G. A. Hitchings is seconded to the Fiji Military Forces. Dated 30 December 1958.

Territorial Force

5th Light Regiment, RNZA

Captain W. P. Adank, also attached to the Southland Technical College Cadets, to be temp. Major. Dated 13 February 1959.

6th Light Anti-aircraft Regiment, RNZA

Lieutenant (temp. Captain) R. P. Davey to be Captain. Dated 6 December 1958.

ROYAL N.Z. ARMOURED CORPS

Territorial Force

Armoured Regiment (Wellington and East Coast), 4th

Lieutenant (temp. Captain) R. H. Bell relinquishes the temp. rank of Captain, and is transferred to the Reserve of Officers, Regimental List, 4th Armoured Regiment (Wellington and East Coast), RNZAC, in the rank of Lieutenant with seniority from 6 December 1954. Dated 15 December 1958.

2nd Lieutenant P. J. Paviour-Smith resigns his commission. Dated 30 December 1958.

THE CORPS OF ROYAL N.Z. ENGINEERS

Territorial Force

Captain E. Senior, A.M.I.C.E., A.M.N.Z.I.E., M.I.E.T., to be temp. Major. Dated 3 February 1959.

4th Field Park Squadron, RNZE

Captain B. J. Rowe, A.M.I.C.E., A.M.N.Z.I.E., to be temp. Major. Dated 3 February 1959.

ROYAL N.Z. CORPS OF SIGNALS

Regular Force

Captain Peter Benjamin Penlington is transferred to the Reserve of Officers, General List, Royal N.Z. Corps of Signals, in the rank of Captain. Dated 17 February 1959.

Territorial Force

1st Divisional Signal Regiment, RNZ Sigs

Major John Wallace Bateman, M.M., E.D., from the Reserve of Officers, General List, Royal N.Z. Corps of Signals, to be Major with seniority from 2 April 1958. Dated 1 August 1958.

ROYAL N.Z. INFANTRY CORPS

Regular Force

N.Z. Regiment

Captain L. J. Sanders to be Major. Dated 1 January 1959.

Territorial Force

1st Battalion, The Wellington Regiment (City of Wellington's Own), RNZ Inf

2nd Lieutenant P. L. Jones to be Lieutenant. Dated 15 February 1959.

1st Battalion, The Wellington West Coast and Taranaki Regiment, RNZ Inf

Lieutenant J. G. Russell to be temp. Captain. Dated 26 September 1958.

1st Battalion, The Hawke's Bay Regiment, RNZ Inf

2nd Lieutenant J. G. Dorrington to be Lieutenant. Dated 7

ROYAL N.Z. ARMY SERVICE CORPS Regular Force

Captain (temp. Major) G. K. Mills to be Major. Dated 1 February 1959.

Lieutenant J. L. Meates to be temp. Captain. Dated 8

December 1958.

Territorial Force

Headquarters, CRASC, N.Z. Division

Lieutenant P. F. Ryan resigns his commission. Dated 2 January 1959.

ROYAL N.Z. ARMY MEDICAL CORPS

Regular Force

Captain (temp. Major) A. V. Futter is granted an extension his engagement for a period of one year, as from 5 March

Lieutenant and Quartermaster J. H. Swann, B.E.M., is reengaged for a period of one year, as from 15 March 1959.

Territorial Force

3rd Field Ambulance, RNZAMC

Captain P. P. E. Savage, E.D., M.B., CH.B., to be Major. Dated 3 February 1958.

1st Casualty Clearing Station, RNZAMC

David George Palmer, M.B., CH.B., to be Captain (on prob.). Dated 23 January 1959.

2nd General Hospital, RNZAMC

John Huston Stewart, M.B., CH.B., to be Captain, and is posted to "C" Company. Dated 17 December 1958.

ROYAL N.Z. ARMY ORDNANCE CORPS

Regular Force

Lieutenant J. B. Glasson to be temp. Captain. Dated 16

September 1958.
Lieutenant (temp. Ca Dated 9 December 1958. Captain) J. B. Glasson to be Captain

THE CORPS OF ROYAL N.Z. ELECTRICAL AND MECHANICAL ENGINEERS

Regular Force (Supernumerary List)

Captain and Quartermaster J. M. Carmichael is re-engaged for a term of one year, as from 6 January 1959.

Territorial Force

3rd Infantry Workshop, RNZEME

Raymond Charles McCartin to be 2nd Lieutenant. Dated 18 October 1958.

Edgar Brian Farrant to be 2nd Lieutenant, next below 2nd Lieutenant R. C. McCartin. Dated 18 October 1958.

ROYAL N.Z. DENTAL CORPS

Regular Force

Lieutenant R. McC. Steven, B.D.S., is transferred to the Reserve of Officers, General List, Royal N.Z. Dental Corps, in the rank of Lieutenant. Dated 7 February 1959.

Lieutenant Ian Gordon Short, B.D.S., from the 2nd Mobile Dental Unit, RNZDC, is granted a Regular short-service commission for a term of two years, in the rank of Lieutenant with seniority from 14 January 1955. Dated 14 January 1959.

Territorial Force

2nd Mobile Dental Unit, RNZDC

Lieutenant I. G. Short, B.D.S., is transferred to the Regular Force. Dated 14 January 1959.

N.Z. ARMY EDUCATION CORPS

Regular Force

Lieutenant L. G. L. Barbour, M.A. (EDIN.), to be Captain. Dated 13 February 1959.

ROYAL N.Z. NURSING CORPS

Regular Force

Charge Sister E. W. Baxter resigns her commission. Dated 1 February 1959.
Charge Sister J. F. Brown ceases to be seconded to the Royal New Zealand Navy, and is seconded to the Royal New Zealand Air Force for duty. Dated 3 February 1959.

Charge Sister K. M. W. Amon is re-engaged for a term of one year, as from 26 January 1959.

Sister F. E. McGilvary is re-engaged for a term of one year, as from 1 March 1959.

Sister A. M. Moore is seconded to the Royal New Zealand

Air Force for duty. Dated 5 January 1959.

N.Z. WOMEN'S ROYAL ARMY CORPS

Regular Force

Captain R. P. R. Montgomery is re-engaged for a term of one year, as from 1 April 1959.

The appointment of 2nd Lieutenant (on prob.) J. S. Twigg

is confirmed, in the rank of 2nd Lieutenant with seniority from 7 July 1958.

2nd Lieutenant J. S. Twigg is granted a Regular short-service commission for a period of three years, as from 7 July 1958. Dated 23 December 1958.

N.Z. CADET CORPS

Southland Technical College Cadets

Captain W. P. Adank, 5th Light Regiment, RI tached, to be temp. Major. Dated 13 February 1959. RNZA, at-

South Otago High School Cadets

Lieutenant K. J. D. Quinn, B.SC., to be Captain. Dated 1 November 1958.

RESERVE OF OFFICERS

Regimental List

1st Battalion, The Auckland Regiment (Countess of Ranfurly's Own), RNZ Inf
With reference to the notice published in the Gazette, Volume II of 1957, page 1422, relating to Captain F. C. Preston, for "in the rank of Captain", substitute "in the rank of Major" Major".

1st Battalion, The Wellington West Coast and Taranaki Regiment, RNZ Inf

Major Ian Charles Webster is posted to the Retired List. Dated 15 January 1959.

Dated 15 January 1959.

Captain Leonard William Coughlin is posted to the Retired List. Dated 15 January 1959.

Lieutenant Albert Edward Welsh is posted to the Retired List. Dated 15 January 1959.

General List

Royal N.Z. Army Medical Corps

Major Robert Alan Wilson, M.C., M.B., CH.B., is posted to the Retired List. Dated 2 February 1959.

The Corps of Royal N.Z. Electrical and Mechanical Engineers With reference to the notice published in the Gazette, Volume II of 1958, page 1031, relating to Lieutenant Patrick John Flood, add "in the rank of Captain".

The under-mentioned are posted to the Retired List:

Royal Regiment of N.Z. Artillery

Captain Howard Maurice James.

Royal N.Z. Armoured Corps

Lieutenant Charles Robert Wadman.

The Corps of Royal N.Z. Engineers

Captain Alan James Hanna Hutchison, A.M.I.C.E., A.M.N.Z.I.E. Lieutenant Eric George Finlayson, in the rank of Captain.

Royal N.Z. Infantry Corps

Major Reginald Curtis Chilvers.
Major Rowland Jones, E.D.
Major Rodney John Mason.
Major Frederick Robert Mangus Watson.
Captain Leonard Onslow Turner.
Captain Robert Stanley Watson, E.D.
Lieutenant Edward Spearman Johnstone Lieutenant Edward Spearman Johnstone.

Royal N.Z. Army Medical Corps

Lieutenant-Colonel Roland Francis Wilson, M.B., CH.B., M.R.C.P., M.R.A.C.P.

Royal N.Z. Dental Corps

Captain John Arthur Gaudin, B.D.S.

Royal N.Z. Chaplains Department

The Rev. Thomas Curtin, Chaplain 4th Class (Roman

Catholic).
he Rev. William Allan Pyatt, M.A., Chaplain 4th Class The Rev. (Church of England).

N.Z. Cadet Corps

Lieutenant-Colonel Rossallan Fraser, E.D., B.A. Captain Jack Horrocks, E.D. Captain Alexander Wyndham Morrison.

Dated 1 February 1959.

Dated at Wellington this 13th day of February 1959. PHILLIP G. CONNOLLY, Minister of Defence. Appointments, Promotion, Extensions of Commissions and Date of Retirement, Transfers, Termination, and Cancella-tion of Commissions, and Retirements of Officers of the Royal New Zealand Air Force

Pursuant to section 15 of the Royal New Zealand Air Force Act 1950, His Excellency the Governor-General has been pleased to approve the following appointments, promotion, extensions of commissions and date of retirement, transfers, termination, and cancellation of commissions, and retirements of officers of the Royal New Zealand Air Force.

REGULAR AIR FORCE

GENERAL DUTIES BRANCH

Extension of Date of Retirement

The age for retirement of Squadron Leader Morgan Brownson Edwards, O.B.E., p.s.a. (78669), is extended for a period of nine months, with effect from 14 March 1959.

Cancellation of Commission

The commission of Acting Pilot Officer Ramon Thomas Farmer (826747) is cancelled, with effect from 10 November

TECHNICAL BRANCH

Transfer to the Retired List

Engineer Division

Wing Commander Geoffrey Cyril Ellis, O.B.E., A.R.A.E.S. (70195), is transferred to the Retired List "A", with effect from 15 March 1959.

ADMINISTRATIVE AND SUPPLY BRANCH

Promotion

Secretarial Division

Flight Lieutenant Charles Edward Baxter, D.F.C. (70096), to be Squadron Leader, with effect from 5 January 1959.

Transfer to the Retired List

Equipment Division

Squadron Leader Gordon Henry Douglas (70291) is transferred to the Retired List "A", with effect from 1 March 1959.

EDUCATION BRANCH

Transfer and Appointment

Flight Lieutenant Brian Hildreth (74968) is transferred from the Education Branch, Reserve of Air Force Officers, to the Regular Air Force, and is granted a short-service commission for a period of five years to be followed by four years in the Reserve of Air Force Officers. He is appointed in his present rank with seniority from 28 January 1957, with effect from 28 January 1959.

TERRITORIAL AIR FORCE

ADMINISTRATIVE AND SUPPLY BRANCH

A ppointment

Special Duties Division

Douglas Campbell McInnes (134217) is granted a commission in the Administrative and Supply Branch (Special Duties Division), Territorial Air Force, for a period of five years to be followed by four years in the Reserve of Air Force Officers. He is appointed to the rank of Flying Officer, with seniority and with effect from 27 January 1959.

AIR TRAINING CORPS

A prointments

Kenneth Stuart Leigh, M.A., is granted a commission in the Air Training Corps in the rank of Flight Lieutenant with seniority from 27 January 1958, with effect from 27 January

Denton Norman Tyler is granted a commission in the Air Training Corps in the rank of Pilot Officer, with seniority and with effect from 23 January 1959.

Termination of Commission

The commission of Pilot Officer Jock Hoe, M.Sc., is terminated, with effect from 4 June 1957.

RESERVE OF AIR FORCE OFFICERS

Extensions of Commissions

The under-mentioned officers are granted extensions of their present commissions until the dates shown:

Flight Lieutenant Noel Elliott Hanna (70168), 12 February

Flight Lieutenant (temp.) Robert Haste Stonyer (74969), 23 February 1963.

Transfers

Flying Officer Trevor Thomas Bland (133912) is transferred from the General Duties Branch, Regular Air Force, to the Reserve of Air Force Officers for a period of four years, with effect from 14 January 1959.

Flight Lieutenant Edmond Penn Malone, B.A. (77262), is transferred from the Education Branch, Regular Air Force, to the Reserve of Air Force Officers for a period of four years, with effect from 12 February 1959.

Flight Lieutenant Albert Edgar Larcombe (131711) is transferred from the Technical Branch (Signals Division), Territorial Air Force, to the Reserve of Air Force Officers for a period of four years, with effect from 29 January 1959.

Flight Lieutenant (temp.) James Denis Ireland (133985) is transferred from the Administrative and Supply Branch (Special Duties Division), Territorial Air Force, to the Reserve of Air Force Officers for a period of four years, with effect from 29 January 1959.

Flying Officer Leonard James Thompson, M.B., Ch.B. (920114), is transferred from the General Duties Branch to the Medical Branch with seniority from 19 December 1956, with effect from 1 January 1959.

(Ag. 20891)

Retirements

The under-mentioned officers are retired, with effect from the dates shown:

Flight Lieutenant Peter Kelvin Frame (70179), 21 January

1959.
Flight Lieutenant (temp.) Ernest Ronald Short (72055), 26 September 1958.

Dated at Wellington this 9th day of February 1959.

PHILLIP G. CONNOLLY, Minister of Defence.

Member of the North Clutha Rabbit Board Appointed (Notice No. Ag. 6677)

PURSUANT to section 24 of the Rabbits Act 1955, the Minister of Agriculture hereby appoints

Alexander John Langford

being an inspector appointed under Part III of the said Act, to be a member of the North Clutha Rabbit Board.

Dated at Wellington this 13th day of February 1959.

C. F. SKINNER, Minister of Agriculture.

Appointment of Members of Skipton Domain Board

Pursuant to the Reserves and Domains Act 1953, the Minister of Lands hereby appoints

Norman Robert King, Alexander Collett Davies Maxwell, and Thomas Edward Pagan

to be members of the Skipton Domain Board, Canterbury Land District, in place of Frederick William Guilford, Fay Marion Isitt (née Guilford), and Margaret Anne Scarlett, re-

Dated at Wellington this 13th day of February 1959.

C. F. SKINNER, Minister of Lands.

(L. and S. H.O. 1/1367; D.O. 8/3/164)

Member of Port Conciliation Committee for the Port of Timaru Appointed

PURSUANT to the Waterfront Industry Act 1953, the Minister of Labour hereby appoints:

Hugh Joseph Culling (nominated by the General Manager of Railways vice Leonard Edward Morrison)

to be a member of the Port Conciliation Committee for the Port of Timaru for a term expiring on 31 March 1959.

Dated at Wellington this 9th day of February 1959.

F. HACKETT, Minister of Labour.

Appointment of Honorary Fishery Officer

Pursuant to the Fisheries Act 1908, the Minister of Marine hereby appoints the person named in the Schedule hereto to be an Honorary Fishery Officer for the purposes of Part I of the Fisheries Act 1908, to hold office until the 31st day of March 1959.

SCHEDULE

· Hans Gfeller, of Milford Sound. Dated at Wellington this 4th day of February 1959. W. A. FOX, Minister of Marine. Resignation of President of the Price Tribunal and Chairman of the Trade Practices and Prices Commission, and Appoint-ment of Trade Practices Appeal Authority

Pursuant to the Control of Prices Act 1947 and to the Trade Practices Act 1958, His Excellency the Governor-General has accepted the resignation of Douglas James Dalglish, Esquire, Judge of the Compensation Court, as President of the Price Tribunal and also as Chairman of the Trade Practices and Prices Commission, and has been pleased to appoint the said to appoint the said

Douglas James Dalglish

to be the Trade Practices Appeal Authority on and from the 13th day of February 1959.

Dated at Wellington this 16th day of February 1959.

P. N. HOLLOWAY, Minister of Industries and Commerce.

Resignations of Members of the Price Tribunal

PURSUANT to the Control of Prices Act 1947, His Excellency the Governor-General has accepted the resignations of Wilfred Fosberrey Stilwell, Esquire, Henry William Sprint Pearce, Esquire, Ian Duff Reid, Esquire, and Douglas William Ashley Barker, Esquire, as ordinary members of the Price Triburgh. Tribunal.

Dated at Wellington this 16th day or February 1959.

P. N. HOLLOWAY, Minister of Industries and Commerce.

Members of Advisory Council of Scientific and Industrial Research Appointed

PURSUANT to section 8 of the Scientific and Industrial Research Act 1952, His Excellency the Governor-General has been pleased to appoint:

Malcolm McRae Burns, C.B.E., M.Sc.(N.Z.), PH.D. (ABERDEEN), F.N.Z.I.C., F.C.S.

to be a member and to be Chairman of the Advisory Council of Scientific and Industrial Research for a term of four years from the 1st day of January 1959, and

Ralph Slade to be a member of the Advisory Council of Scientific and Industrial Research for a term of four years from the 1st day of January 1959.

Dated at Wellington this 9th day of February 1959.

P. N. HOLLOWAY, Minister in Charge of the Department of Scientific and Industrial Research.

Justice of the Peace Resigns

It is notified for general information that William Stanley Cato, Esquire,

of 83 Bassett Road, Remuera, Auckland, has resigned his appointment as a Justice of the Peace.

Dated at Wellington this 16th day of February 1959.

S. T. BARNETT, Secretary for Justice.

Officiating Ministers for 1959-Notice No. 2

PURSUANT to the Marriage Act 1955, the following names of officiating ministers within the meaning of the said Act are published for general information:

The Church of the Province of New Zealand, Commonly Called the Church of England

The Reverend Peter Hamilton Tovey, B.A.

The Presbyterian Church of New Zealand

The Reverend Ian Joseph Cairns, M.A.

The Reverend John Cyrus Greenbank.
The Reverend Jacques Frederick Hopkins.

The Reverend Allan Morgan, B.A.

Baptists

Pastor Frederick Lloyd Allen.

The Assemblies of God in New Zealand Pastor Hamilton Richard Cohen.

Liberal Jewish Congregation of Auckland Reverend John Glatt.

Dated at Wellington this 17th day of February 1959.

J. G. A'COURT, Registrar-General.

Members of the North Clutha Rabbit Board Elected (Notice No. Ag. 6678)

Notice has been received from the returning officer appointed to hold the first election of members of the North Clutha Rabbit Board that

> Ernest Buchanan Roulston, Eric Bruce McCrostie, David Gardner Birss, Ronald Wright McCredie, and Raymond Walter Tourell

have been duly elected as members of the said Board.

Dated at Wellington this 13th day of February 1959.

C. F. SKINNER, Minister of Agriculture.

(Ag. 20891)

Defining the Tauranga Abattoir District and Declaring That the Tauranga Borough Council Shall be the Controlling Authority of the Abattoir District (Notice No. Ag. 6679)

Pursuant to section 15 of the Meat Act 1939, the Minister of Agriculture hereby declares that the Tauranga Abattoir District shall hereafter consist of the whole of the districts of:

(a) The Borough of Tauranga;
(b) The Borough of Mount Maunganui;
(c) The Borough of Te Puke;
(d) The County of Tauranga;

and further declares that the Tauranga Borough Council shall be the controlling authority of the said abattoir district. Dated at Wellington this 13th day of February 1959.

C. F. SKINNER, Minister of Agriculture.

Reservation of Land and Vesting in the Rotorua Borough
Council

Pursuant to the Land Act 1948, the Minister of Lands hereby sets apart the lands described in the Schedule hereto as reserves for recreation purposes, and further, pursuant to the Reserves and Domains Act 1953, vests the said reserves in the Mayor, Councillors, and Citizens of the Borough of Rotorua, in trust, for that purpose.

SCHEDULE

SOUTH AUCKLAND LAND DISTRICT

Lots 27 and 92, D.P. S. 604, being part Section 35, Suburbs of Rotorua, situated in Block I, Tarawera Survey District: Total area, 5 acres and 20.7 perches, more or less.

Dated at Wellington this 13th day of February 1959.

C. F. SKINNER, Minister of Lands.

(L. and S. H.O. 43985; D.O. 8/3/46)

Reservation of Land and Vesting in the Mosgiel Borough Council

Pursuant to the Land Act 1948, the Minister of Lands hereby sets apart the lands described in the Schedule hereto as reserves for recreation purposes, and further, pursuant to the Reserves and Domains Act 1953, vests the said reserves in the Mayor, Councillors, and Citizens of the Borough of Mosgiel, in trust, for that purpose.

SCHEDULE

OTAGO LAND DISTRICT

Lots 1 and 2, D.P. 9385, being part Section 6, Block VI, East Taieri Survey District: Area, 14 acres 3 roods 3 perches,

more or less.

Also Lot 15, D.P. 8961, being part Sections 4 and 5, Block VI,
East Taieri Survey District: Area, 25 acres 3 roods 35 perches, more or less.

Dated at Wellington this 13th day of Feburary 1959.

C. F. SKINNER, Minister of Lands.

(L. and S. H.O. 1/1107/10; D.O. 3/404/9)

Change of the Purpose of a Reserve

PURSUANT to the Reserves and Domains Act 1953, the Minister of Lands hereby changes the purpose of the reserve described in the Schedule hereto from a reserve for the purpose of utility to a reserve for recreation purposes.

SCHEDULE

CANTERBURY LAND DISTRICT

RESERVE 4781, situated in Block VII, Christchurch Survey District: Area, 1 acre 2 roods 2·1 perches, more or less. Parts certificates of title, Volume 517, folio 44, and Volume 581, folio 36. (S.O. Plan 8843.)

Dated at Wellington this 13th day of February 1959.

C. F. SKINNER, Minister of Lands.

(L. and S. H.O. 1/1107/9; D.O. 8/3/180) C

Cancellation of the Vesting in the Kiwitea County Council and Revocation of the Reservation Over Reserves

PURSUANT to the Reserves and Domains Act 1953, the Minister of Lands hereby cancels the vesting in the Chairman, Councillors, and Inhabitants of the County of Kiwitea and revokes the reservation for gravel purposes over the lands described in the Schedule hereto.

SCHEDULE

WELLINGTON LAND DISTRICT

SECTIONS 2, 4, 9, 11, 14, 17, and 18, Block IV, Umutoi Survey District: Total area, 4 acres 3 roods, more or less.

Dated at Wellington this 13th day of February 1959.

C. F. SKINNER, Minister of Lands.

(L. and S. H.O. 6/5/225; D.O. 8/5/303)

Cancellation of the Vesting in the Pohangina County Council and Revocation of the Reservation Over Reserves

Pursuant to the Reserves and Domains Act 1953, the Minister of Lands hereby cancels the vesting in the Chairman, Councillors, and Inhabitants of the County of Pohangina and revokes the reservation for gravel purposes over the lands described in the Schedule hereto.

SCHEDULE

WELLINGTON LAND DISTRICT

Sections 41, 43, Block IV, Sections 14, 23, 25, 26, 27, 28, 29, 31, 40, 41, 42, Block VII; Section 4, Block VIII; Sections 12, 14, 15, Block X; Umutoi Survey District: Total area, 32 acres 2 roods, more or less.

Dated at Wellington this 13th day of February 1959.

C. F. SKINNER, Minister of Lands.

(L. and S. H.O. 6/5/225; D.O. 8/5/303)

Revocation of the Reservation Over a Reserve

PURSUANT to the Reserves and Domains Act 1953, the Minister of Lands hereby revokes the reservation as a reserve for quarry purposes over the land described in the Schedule hereto.

SCHEDULE

GISBORNE LAND DISTRICT

Section 14, Block XII, Patutahi Survey District (Te Ara Settlement): Area, 1 acre, more or less. (S.O. Plan 1564.) Dated at Wellington this 13th day of February 1959.

C. F. SKINNER, Minister of Lands.

(L. and S. H.O. 19369; D.O. 4/38)

Revocation of the Reservation Over a Reserve

Pursuant to the Reserves and Domains Act 1953, the Minister of Lands hereby revokes the reservation as a reserve for gravel purposes over the land described in the Schedule hereto.

SCHEDULE

WELLINGTON LAND DISTRICT

SECTION 5, Block IV, Umutoi Survey District: Area, 2 roods,

Dated at Wellington this 13th day of February 1959.

C. F. SKINNER, Minister of Lands.

(L. and S. H.O. 6/5/225; D.O. 8/5/303)

Revocation of the Reservation Over Reserves

PURSUANT to the Reserves and Domains Act 1953, the Minister of Lands hereby revokes the reservation over the lands described in the Schedule hereto as reserves for the purposes specified at the end of the respective descriptions of the said lands.

SCHEDULE

WELLINGTON LAND DISTRICT

Section 192, Town of Linton: Area, 1 acre, more or less. Part certificate of title, Volume 148, folio 117. (Municipal.)
Part Section 193, Town of Linton: Area, 3 roods 1.5 perches, more or less. Part certificate of title, Volume 148, folio 117. (Site for a Town Hall and Mechanics' Institute.)

Dated at Wellington this 13th day of February 1959.

C. F. SKINNER, Minister of Lands.

(L. and S. H.O. 51040; D.O. R. 177, 8/2/9)

Declaring Land Acquired for a Government Work to be Crown Land

Pursuant to section 35 of the Public Works Act 1928, the Minister of Works hereby declares the land described in the Schedule hereto to be Crown land for the purposes of the Land Act 1948 as from the 23rd day of February 1959, subject as to Lot 70, D.P. 19992, to the fencing agreement contained in memorandum of transfer No. 274971, Auckland Land Registry, subject as to Lot 27, D.P. 45465, to the building-line restriction contained in K. 64022, Auckland Land Registry, and subject as to Lot 2, D.P. 45998, to the fencing agreement contained in memorandum of transfer No. 44238, Auckland Land Registry.

SCHEDULE

NORTH AUCKLAND LAND DISTRICT

ALL those pieces of land described as follows:

A. R. P. Being

A. R. P. Being

0 1 0 Lot 70, D.P. 19992, situated in Block IV, Drury
Survey District, Borough of Papakura. All
certificate of title, Volume 1027, folio 39,
Auckland Land Registry.

0 0 29 1 Lot 27, D.P. 45465, situated in Block XIV,
Otahuhu Survey District, Borough of Manurewa. All certificate of title, Volume 1591, folio
88, Auckland Land Registry.

0 1 3 2 Lot 2, D.P. 45998, situated in Block VI, Otahuhu
Survey District, Borough of Otahuhu. All
certificate of title, Volume 1590, folio 96,
Auckland Land Registry.

Detect at Wellington this 11th day of February 1959.

Dated at Wellington this 11th day of February 1959.

H. WATT, Minister of Works.

(P.W. 24/2646/4/3; D.O. 2/146/117)

Declaring Land Acquired for a Government Work and Not Required for That Purpose to be Crown Land

PURSUANT to section 35 of the Public Works Act 1928, the Minister of Works hereby declares the land described in the Schedule hereto to be Crown land subject to the Land Act 1948 as from the 23rd day of February 1959.

SCHEDULE

HAWKE'S BAY LAND DISTRICT

ALL that piece of land in the Hawke's Bay Land District containing 27·2 perches, situated in the Borough of Waipawa, Hawke's Bay R.D., and being Lot 2, D.P. 6586, part Block 56, Patangata Crown Grant District. All certificate of title, H.B. Volume 101, folio 32.

Dated at Wellington this 11th day of February 1959.

H. WATT, Minister of Works.

(P.W. 24/3324; D.O. 5/38/4)

Declaring Land Acquired for a Government Work and Not Required for That Purpose to be Crown Land

PURSUANT to section 35 of the Public Works Act 1928, the Minister of Works hereby declares the land described in the Schedule hereto to be Crown land subject to the Land Act 1948 as from the 23rd day of February 1959.

SCHEDULE

CANTERBURY LAND DISTRICT

ALL that piece of land containing 39 perches, situated in the Borough of Lyttelton, being Reserve 4607, being part Town Sections 96 and 97. All the land in Proclamation No. 345562, Canterbury Land Registry.

Dated at Wellington this 11th day of February 1959.

H. WATT, Minister of Works.

(P.W. 24/1207; D.O. 14/2)

Declaring Land Taken for a Government Work and Not Required for That Purpose to be Crown Land

PURSUANT to section 35 of the Public Works Act 1928, the Minister of Works hereby declares the land described in the Schedule hereto to be deemed to have been Crown land subject to the Land Act 1948 as from the 23rd day of January 1957.

SCHEDULE

CANTERBURY LAND DISTRICT

ALL that piece of land containing 28.8 perches, situated in Block IX, Christchurch Survey District, Canterbury R.D., being Lot 22, D.P. 19901, and being part Rural Section 1469. Part certificate of title, Volume 598, folio 40, Canterbury Land Registry.

Dated at Wellington this 13th day of February 1959.

H. WATT, Minister of Works.

(H.C. X/2/245/3; D.O. X/2/334/1)

Notice of Intention to Take Additional Land in the Borough of Waipukurau for a Public School, Being Land Adjoining the Present Site of the Central Hawke's Bay College and Required for an Extension Thereto

Notice is hereby given that it is proposed, under the provisions of the Public Works Act 1928, to take the additional land described in the Schedule hereto for a public school. And notice is hereby further given that the plan of the land so required to be taken is deposited in the post office at Waipukurau and is there open for inspection; and that all persons affected by the taking of the said land should, if they have any well grounded objections to the taking of such land, set forth the same in writing and send such writing, within 40 days from the first publication of this notice, to the Minister of Works at Wellington.

SCHEDULE

HAWKE'S BAY LAND DISTRICT

ALL that piece of land containing 10 acres, situated in the Borough of Waipukurau, Hawke's Bay R.D., and being part Lots 9 and 10 on a subdivisional plan of part Block 16, Waipukurau Crown Grant District; as the same is more particularly delineated on the plan marked P.W.D. 158070 (P.W. Napier 3332) deposited in the office of the Minister of Works at Wellington, and thereon edged red.

As witness my hand at Wellington this 11th day of February 1959.

H. WATT, Minister of Works.

(P.W. 31/1212; D.O. 13/63)

Limited Speed Zone

PURSUANT to the Transport Act 1949, the Minister of Transport hereby gives notice that the portion of road specified in the Schedule to this notice is hereby declared to be a limited speed zone for the purposes of the Traffic Regulations 1056*

SCHEDULE

SITUATED within Springs County at Selwyn Huts:

Spackman Avenue (from 8 chains north and then east of Anderson Avenue to 10 chains south of Medding Avenue).

Dated at Wellington this 12th day of February 1959. J. MATHISON, Minister of Transport.

*S.R. 1956/217

Amendment No. 1: S.R. 1957/252 Amendment No. 2: S.R. 1958/115

(TT. 9/15/240)

Limited Speed Zone Declared

PURSUANT to the Transport Act 1949, the Minister of Transport hereby gives notice that the portion of road specified in the Schedule to this notice is hereby declared to be a limited speed zone for the purposes of the Traffic Regulations 1956.*

SCHEDULE

SITUATED within Wallace County at Orawia-

Tuatapere-Clifden, Orawia Main Highway No. 292 (from the south-western end of the bridge over the Orawia River to the road to Pukemaori)

Dated at Wellington this 9th day of February 1959.

J. MATHISON, Minister of Transport.

*S.R. 1956/217 Amendment No. 1: S.R. 1957/252 Amendment No. 2: S.R. 1958/115

(TT. 9/15/141)

Limited Speed Zone Declared

PURSUANT to the Transport Act 1949, the Minister of Transport hereby gives notice that the portion of road specified in the Schedule to this notice is hereby declared to be a limited speed zone for the purposes of the Traffic Regulations 1956.*

SCHEDULE

SITUATED at Doyleston within Ellesmere County-

That portion of the Sockburn-Rakaia Huts Main Highway No. 114 from a point 10 chains south-west of its junction with Drain Road to a point 10 chains north-east of its junction with Petticoat Lane.

Dated at Wellington this 5th day of February 1959.

J. MATHISON, Minister of Transport. *S.R. 1956/217

Amendment No. 1: S.R. 1957/252 Amendment No. 2: S.R. 1958/115

(TT. 9/15/132)

Closely Populated Locality Declared

Pursuant to the Transport Act 1949, the Minister of Transport hereby gives notice that the roads and portions of roads specified in the Schedule to this notice are hereby declared to be a closely populated locality for the purposes of section 36 of the Transport Act 1949.

SCHEDULE

SITUATED within Southland County at Grassmere and Waikiwi-

Bay Road Main Highway No. 272 (from 4 chains west of Paterson Street to the Queenstown-Invercargill State Highway No. 65), Palmer Street, Heywood Street, Paterson Street, Harvey Street, Tanner Street, Stobo Street, Drury Lane, Ross Street, Wallace Street, Price Street, Elgin Street, Charles Street, Galway Street, Bullar Street, Willis Street, Dudley Street, Renfrew Street (from Gloucester Street to the Queenstown-Invercargill State Highway No. 65), Ruru Street, Durham Street, Fraser Street, Huia Street, Moa Street, Kakapo Street, Weka Street, Kereru Street, West Plains Road (from Gloucester Street to the Queenstown-Invercargill State Highway No. 65), Gloucester Street.

Dated at Wellington this 5th day of February 1959.

Dated at Wellington this 5th day of February 1959.

J. MATHISON, Minister of Transport.

(TT. 9/15/144)

Revoking a Closely Populated Locality

Pursuant to the Transport Act 1949, the Minister of Transport hereby gives notice that the Warrant under section 3 of the Motor Vehicles Amendment Act 1936 dated the 11th day of January 1938,* which relates to part of the Napier-Hastings via Fernhill Main Highway No. 28 in Hawke's Bay County in hereby revoked.

Dated at Wellington this 10th day of February 1959.

J. MATHISON, Minister of Transport.

*Gazette, No. 1, 13 January 1938, Vol. I, p. 21 (TT. 9/15/94)

Approval of Testing Officer Under the Motor Drivers Regulations 1940

Pursuant to regulation 5 of the Motor Drivers Regulations 1940, the Minister of Transport hereby approves of the person named in column 2 of the Schedule hereunder being a testing officer under the said regulations for the authority specified in column 1 of the said Schedule.

SCHEDULE

Column 2 Column 1 Thomas Jeffery Cleaver. Whakatane County Council Dated at Wellington this 12th day of February 1959.

J. MATHISON, Minister of Transport.

Exemption Order Under the Motor Drivers Regulations 1940

PURSUANT to the Motor Drivers Regulations 1940, the Minister of Transport hereby orders and declares that the provisions of clause (1) of regulation 7 of the said regulations so far as they relate to the driving of heavy trade motors shall not apply to the person hereinafter mentioned, but in lieu thereof the following provision shall apply:

A motor driver's licence issued under the Motor Drivers Regulations 1940 to the person described in column 1 of the Schedule hereunder may authorise him to drive a heavy trade motor in the course of his employment for the employer described in column 2 of the said Schedule, but shall not authorise him, while he is under the age of 18 years, to drive a heavy trade motor for any other purpose.

SCHEDULE

Column 1 (Driver) homas Miller, Norton Road, Hastings Thomas

Column 2 (Employer) Trustees in the Estate of Arthur Miller, care of Kelly, McNeil, and Co., P.O. Box 86, Hastings.

Dated at Wellington this 9th day of February 1959.

J. MATHISON, Minister of Transport.

Approval of Red Reflectors for Motor Vehicles in Terms of the Traffic Regulations 1956

PURSUANT to clause (2) of regulation 41 and regulation 63 of the Traffic Regulations 1956,* the Minister of Transport hereby approves for the purposes of the said regulations red reflectors of the make and type described in the Schedule hereto.

SCHEDULE

TAIL-lamp assemblies incorporating reflex reflectors marked "Guide R2-59" fitted as standard equipment to 1959 model Pontiac passenger vehicles.

Dated at Wellington this 5th day of February 1959.

J. MATHISON, Minister of Transport.


*S.R. 1956/217

Amendment No. 1: S.R. 1957/252 Amendment No. 2: S.R. 1958/115

Combined "Bus Stop" and "Parking" Sign

Pursuant to subclause (2) of regulation 120 of the Traffic Regulations 156,* the Minister of Transport hereby prescribes, as provided in the Schedule hereto, the dimensions, shape, colours, and wording of a traffic sign to combine a sign of Class D number 6 and a sign of Class D number 9 as described by subclause (1) of the said regulation.

SCHEDULE



The upper portion of the sign shall consist of black letters and numerals on a yellow ground. The lower portion of the sign shall consist of yellow numerals and letter on a black ground.

Note—The numerals are for illustration only and may be replaced by other appropriate numerals.

Dated at Wellington this 5th day of February 1959.

J. MATHISON, Minister of Transport.

*S.R. 1956/217

Amendment No. 1: S.R. 1957/252 Amendment No. 2: S.R. 1958/115

(TT. 9/2/3)

Declaring Land to be Subject to the Provisions of Part XXIV of the Maori Affairs Act 1953 (Tamata Development

Pursuant to section 330 of the Maori Affairs Act 1953, the Board of Maori Affairs hereby declares that on and from the date of the publication of this notice in the Gazette the land described in the Schedule hereto shall be subject to the provisions of Part XXIV of the Maori Affairs Act 1953.

SCHEDULE

TARANAKI LAND DISTRICT

Block and Area Survey District XVI, Waitara A. R. P. 239 0 0 Land Section 5 (C/T 44/214) Dated at Wellington this 10th day of February 1959.

For and on behalf of the Board of Maori Affairs-

E. A. McKAY, Assistant Secretary for Maori Affairs.

(M.A. 15/5/141; D.O. 6/278)

NEW ZEALAND METEOROLOGICAL SERVICE

CLIMATOLOGICAL TABLE—Summary of the Records of Temperature, Rainfall, and Sunshine for January 1959

			1			eratures in					- Suits		for Januar Rainfall in 1			1
Station		Height of Station	3.5-	ans of	Mean	Differ-	A		Maximum nimum	and	-				cimum	Bright
	• • •	Above M.S.L.		В	of A and B	ence From Normal	ļ	1	Mini-	Date	Total Fall	No. of Rain Days	Differ- ence From		all	Sun- shine
			Max.	Min.			mum		mum	Dute		Day	s .Normal	Amoun	t Date	
Te Paki, Te Hapua		Ft. 200	°F.	°F.	°F. 68·5	+3.8	°F.	25	°F.	22	ln.			In.		Hrs.
Kaitaia		261	74.9	62.2	68.6	+2.8	* 77·6 * 82·8			23	$\begin{vmatrix} 11.71 \\ 8.72 \end{vmatrix}$	13	+8.32*		8	169
Kerikeri		240	74.8	61.8	68.3	+3.4				23	13.54	14	+5·24* +9·04*		13	161
Waipoua State Forest		225	73 · 8	59.6	66.7	+3.7	79.9		50.2	27	4.23	14	-0.19	0.83	9	143
Dargaville		65	74 2	59.5	66.8	1	81.0		49.5	1	5.40	12		1.67	30	130
Glenbervie, Whangarei Riverhead		350	72.8	58.6	65.7	+2.3		1	46.2	27	9.42	15	+4.77*		2	144
Woodhill	• • •	100	73.6	60.7	66·0 67·2	+3.6	81·5 86·2		43 · 5	1	5.11	10	+1.16*		30	
Whenuapai	• •	102	74.6	59.5	67.0	+3.2			46.4	1	5·14 5·10	12	$\begin{array}{c c} +1.41* \\ +1.51* \end{array}$		30	100
Auckland		160	74.6	62.4	68.5	+2.1	80.2		52.0	3	4.65	9	+1.47	1.36	30	198 188
Oratia, Henderson Owairaka		138	74.6	57.8	66 2	+2.5			43.8	1	6.79	10	+2.47*		12	
Otara	• •	134	73.8	61·2 59·1	66.8		81.4	1 7 .	50·2 45·5	1	4.95	9	+1.49*	1.68	30	
Paerata	• •	150	74.9	57.9	66.4	+i:7*			47.0	1	3 · 54	11 11	+0.74	1.30	30 30	
Thames		10	76.3	61.9	69 · 1		84.4		54 · 1	j ĝ	3.55	9	10.74	1.49	30	::
Tairua Forest Maioro	• •	1172	75·3 73·7	60.6	68·0 67·0	12.68	84.0		52.0	1, 17	5.23	8		1.80	13	
Maramarua	• •	124	76.3	56.7	66.5	$\begin{array}{c c} +3.6^{*} \\ +2.5^{*} \end{array}$		28	50·2 44·7	1	5·88 3·41	12	+2.46*	2.47	13	• • •
Paeroa	• • •	27	77.5	59.3	68.4	+2.2*		17	50.4	1	3.41	10	$+0.24* \\ -0.23$	0·98 1·46	30	• • •
Waihi	• •	354	75.1	58.6	66.8	+2.3	81 · 2	25	48.0	18	4.37	15	$-1 \cdot 11$	1.15	30	i71
Te Aroha Tauranga	• •	46 12	78·5 74·5	59·5 60·2	69·0 67·4	$\begin{array}{c c} +1.9 \\ +2.8 \end{array}$	86.0	17	52.0	17 9	5.18	8	+1.46	2.55	13	
Ruakura Farm, Hamilto	on	131	76.0	56.5	66.2	$\begin{vmatrix} +2.8 \\ +3.1 \end{vmatrix}$	83.0	26	51·9 45·3	17, 8 27	4·21 4·25	7	$\begin{array}{c c} +0.27 \\ +0.77 \end{array}$	2.15	13	201
Whatawhata		340	76 · 1	56.7	66 · 4		83.3	17	44.0	1	4.16	12	TU. //	1·20 1·52	30 29	184 188
Rukuhia	• •	215	76.0	57.8	66.9	+2.5*		17	47.2	1	4.53	9	+0.88*	2.02	30	195
Rotoehu Plantation Whakatane	• •	235	74·6 75·9	56·4 59·9	65·5 67·9	$\begin{array}{c c} +2\cdot 2 \\ +2\cdot 5 \end{array}$	86.0	27	46·8 51·5	17 17	5·23 5·09	8	+0.41*	2.95	13	::
Opotiki	• •	27	75.5	59.5	67.5] -1 2 3	80.5	18	49.0	17	7·21	7 9	+0.89*	2·69 3·25	13 13	223 213
Kawerau	• •	100	79.6	58.2	68.9		89.0	25, 26	48.5	17	$5 \cdot 08$	9	:: }	2.46	13	
Arapuni Waikeria	• •	350 156	77 · 7 77 · 2	56·7 57·6	67·2 67·4	••	84.0	19	50.1	8	7.43	10	+3.56	1.72	29	
Whakarewarewa	• •	1,006	74.4	55.7	65.0	+2.4*	83.3	17 26	47·0 46·9	1 17	3·83 6·42	10 10	+1 89*	0·95 2·11	30 18	190
Kaingaroa		1,800	74.8	51 1	63.0	+3.6	84 · 2	26	41.0	8	4.44	7	-0.50	2.16	13	
Waiotapu Wairapukao		1,000 1,600	76·1 75·3	53·9 51·3	$65.0 \\ 63.3$	+4.6	84.7	26	42.7	17	4.71	8	+0.50	1.75	13	
Pureora State Forest	• •	1,800	71.9	53.3	62.6	+4.8	86·0 83·0	26 18	33.0	17	6·11 5·91	5	+1.87*	1·82 1·87	13	• •
Gisborne	• •	14	76.8	56.6	66.7	+1.9	95.0	27	41.2	9	1.50	11	-1.04*	0.50	30	214
Manutuke, Gisborne Waerengaokuri		$\begin{bmatrix} 100 \\ 1,130 \end{bmatrix}$	75·7 31·3	56.5	66.1	+1.3*	92.3	27	44.4	9	1 · 27	8	-1.13*	0.39	30	
Taupo	••	1,232	75.6	54.6	63·0 64·8	$^{+0\cdot6*}_{+2\cdot8*}$	88·0 84·0	27 19, 26	40 2	9	1·82 4·54	12	$-1.88* \\ +1.21$	0.47	13	
Minginui Forest		1,650	77.7	50.0	63.8		87.5	26	34.0	17	6.39	7	+1.71	1 · 84	13 12	212
Pukahunui, Kaingaroa		2,190	71.8	51.9	61.8	+4.0*	83 · 4	19	38 6	8	5.52	15	-0.13*	2.20	14	• •
Lake Waikaremoana Waimihia		2,100 2,546	69·7 70·9	54·5 49·2	62·1 60·0	$+2\cdot 1$	85.2	26	43.5	22	4.37	16	-1.37	0.98	5, 30	
Taumarunui	::	560	81.0	56.6	68.8	+5.0	82·4 92·0	19 19	43.0	19	6·88 5·86	9	$+1.92* \\ +2.07$	2.90	13 12	220
New Plymouth Airfield		143	73.2	.57 - 7	65 · 4	+3.8*	83.8	17	51.0	17	3.78	10	-0.59*	1.52	29	220 245
Te Wera (State Forest) Chateau Tongariro	•••	590 3,670	75 · 2	52.5	63 - 8	• • •	84 9	20	42.0	2	5.59	6	[2.56	12	• • •
Karioi .		2,125	73 6	51.2	62.4	+5.4	83.0	19	42.8		2.80	6	$-\dot{0}.88$	1:31	i2	
Wairoa		21	76.2	59 · 4	67.8		90.0	27	51.3	9	3.26	11	-0.03	1.24	30	213
Esk Forest Tangoio	i i	1,300	70·9 71·6	52·3 56·8	61.6		85.5	26	42.0	8	4 00	15		1.17	14	
Kuripapanga		1,600	73.6	50.2	64.2		89·7 82·6	27 19	50·0 39·2	2, 7	2·54 2·72	12 11		0.58	13	• •
Napier		5	74.4	59.4	66.9	+1.4	95.0	27	51.2	17	1 64	8	-0.97	0.49	13	209
Hastings Havelock North		45 37	77·6 74·1	56·8 54·7	67·2 64·4	+1.9	91 · 4 87 · 5	27	47.0	9	2.63	8		0.95	13	
Gwavas		1,140	72 7	50.2	61.4	+0.6*	87.0	27 27	43·5 40·0	9 8	2.54	8		0.97	13	• •
Manaia		320	70.6	55.7	63.2	[76.5	18	46.6	4	4 41	7	-0.36	1.41	29	• •
Wanganui Waipukurau	••	72 450	73·8 74·0	58.6	66.2	$+2.7 \\ +1.1*$	79.9	11	52.2	7	7.43	5		3.58	29	260
Marton	::	462	72.2	53·5 54·7	63·8 63·4	+2.3*	84 · 3 79 · 4	26 18	44·8 46·3	17	1·44 7·09	7		0·41 3·70	12	190
Ohakea		155	73 · 4	57.2	65.3	+2.5*	81.6	18	45.0		6.25	6		2.76	12 29	246
Flock House, Bulls			72.2	56.7	64.4	+2.6	80.0	17	48 · 4	7	6.65	7	+4.39	2.76	29	
Palmerston N., D.S.I.R. Dannevirke		110 685	74 · 7	57.0	65.8	+3.4	84.2	18	50.0	9	6.36	1	+3.16	2.64	29	242
Rata Farm, Te Uri			66.9	47.7	57:3		81.0	i9	36.4	7	2:99	io		0.99	i2	• • •
Mangamutu, Pahiatua	• •		72.9	53 · 1	63.0		83 · 2	18	38.8	8	4.47	8		1.88	29	•
Levin Kapiti Island	•••		72.0	55·4 56·4	63·7 64·1	$+2 \cdot 3* \\ +2 \cdot 2$	78·2. 79·0	18	44.5		5.10	7		1 · 80	29	228
Paraparaumu			72.1	55.3	64.0	+2.2	80.4	18 18	47·2 40·2		5·37 4·42	10		2·14 1·49	30 29	270
Waingawa, Masterton		340	76.2	52.1	64.2	+1.8	91.5	19	37.0		2.27			0.57	31	244
Ngaumu, Masterton Wallaceville			73·5 73·2	49.9	61.7	2.1*	89.0	19	32.0		2.08	10		0.76	12	
Gracefield, Lower Hutt			72.8		63·2 64·0	+3.1*	84·4 82·8	19 19	37·4 41·5		3.01	8		1.74	29	253
Makara		800	65 · 8	54.8	60:3	••	75.2	19	44.9		3.41	11		1 · 20	29 29	••
Wellington			70.2		63.6	+2.6	83 · 1	19	46.1	4	3 · 44	11	0.36	1.02	29	266
Riwaka Nelson Airfield	• •		74·8 72·3		64.4	+2.6	84·5 84·1	27 27	44.5		1.59	6		0.65	29	
Appleby, Nelson					65.0	+2.2	85.4	26	45·0 47·3		1 · 19 1 · 65			0·59 0·55	29	295
Woodbourne		89	76.5	55.2	65.9	+2.6*	87.5	27	40.6	7	0.55	4	-1.56*	0.30	29	• •
Blenheim Lake Grassmere					64.8	+2.2*	88.1	27	38.4	7 (0.53	4	-1.46*	0.30	29	252
Golden Downs					63·8 63·4	+4.4	86.3	27 19	44·5 40·1		0·36 2·12	7		0·15 0·73	29	249
Waihopai		860	77.3	53.0	65.2	+3.0	92.6	26	41.6	4	1 · 61			0.73	11 13	••
Westport					62.8		82.0	20	46.5	4 :	2 · 39	6	-4·72*	0.71	12	285
Molesworth	2				59·6 62·6		88·8 76·4	26	32·0 45·0		1 · 98 3 · 70			1 · 71 1 · 20	13 12	256
Hanmer	1	,270	75.0	48.6	61 · 8	+2.1	89.5	26	36.0	7 3	2.09	9	-1.44	0.58	12	256 243
Hokitika South	•• '	15	68.3	52.8	60.6		75.0	20	41 · 2		5 · 46			2.13	12	294

CLIMATOLOGICAL TABLE—Summary of the Records of Temperature, Rainfall, and Sunshine for January 1959—continued

			Air	Temper	atures in	Degrees	(Fahrenh	eit)			Ra	infall in In	ches		
Station	Height of Station Above	Mea	ns of	Mean of A	Differ- ence	Ab	solute Ma Mini	ximum a	and	Total	No.	Differ- ence	Maxii Fa		Bright Sun- shine
	M.S.L.	A Max.	B Min.	and B	From Normal	Maxi- mum	Date	Mini- mum	Date	Fall	Rain Days	From Normal	Amount	Date	
	Ft.	°F.	°F.	°F.		°F.	10	°F.		In.	1	0.24	In.	12	Hrs.
Balmoral	650	76.4	50.0	63.2	+1.6	94.0	18	35.0	4	1.82	9	-0.24	0·43 0·32	13 12	
Lake Coleridge	1,195	74.0	50.2	62 · 1	$+2\cdot7$	91.0	18	37.0	3, 4	0·88 2·83	12	$-1.58 \\ -0.57$	1.18	14	
Eyrewell	520	72.8	52.1	62.4		89.0	19	36·0 39·5	3	6.16	9	-0.37	1.63	27	
Franz Josef	450	72.1	51 · 1	61.6		87.2	20 26	41.0	4	2.19	13	− 0 .70*	0.74	31	
Ashley Forest	350	70 · 1	53.4	61.8	+1.3*	87.4	26	38.7	7	$\frac{2.19}{2.70}$	11	-0.08	0.93	14	
Darfield	640	75.3	52 · 1	63.7	+2.9	91.0		37.6	7	1.80	8	-0.00	1.14	31	216
Christchurch Airport	94	71.8	53.4	62.6	1 2 0	91·1 92·1	19 19	39.5	7	1.65	8	-0.58	0.92	31	i
Christchurch	22	72.9	53.8	63 · 4	$ \begin{array}{c} +2 \cdot 0 \\ +2 \cdot 0 \end{array} $	89.6	19	39.1	7	1.61	6	-0.48*	1.09	31	
Wigram	74	72.8				89.0	19	43.5	7	1 38	7	-0.94*	0.48	2	242
Akaroa	150	73.7	55·9 51·5	64·8 62·1	$\begin{array}{c c} +2.8 \\ +1.7 \end{array}$	87.5	26	$\frac{43}{32.7}$	7	1.65	5	-0.45	0.88	31	222
Lincoln	36	72.7	52.2	$62.1 \\ 62.0$	1	90.4	18	41.2	3	3.50	14	0 45	1.34	14	202
Highbank	1,102 $2,510$	71.7	32.2	02.0		30.4	10	41 2		3 30	1		1.51		
The Hermitage	(0)	72:2	51.2	61.7	+2.1*	93.2	18	37.0	27	1.29	9	-1.15*	0.47	31	
Winchmore	15	67.4	51.3	59.4	+1.3*	77.6	20	38.6	31	3.19	11	-11.86*	1.30	12	293
Haast	323	77.0	53.1	65.0	+4.0	99.0	18	36.8	7	1.74	8	-0.89	0.57	14	202
Ashburton	1 004	72.0	49.0	60.5	+1.3	93.0	18	35.0	3	1.42	8	-1.60	0.50	13	
Fairlie	56	73.2	53.5	63.4	+2.8	85.2	19	38.8	4	1.64	10	-0.73	0.42	14	200
Adair	200	68.6	52.9	60.8	+1.8*	85.1	18	40.8	3	1.81	9	-0.73*	0.40	31	
Tara Hills, Omarama	1 (00	78.6	48.6	63.6	+3.6*	93.9	21	3 4·8	4	0.78	7	-1.44*	0.22	27	289
Benmore, Otematata	000	76.4	51.9	64.2		96.5	18	37.8	4	0.87	7	1	0.27	27	
Milford Sound	20	67.8	52.2	60.0	+2.8	79.8	21	40.3	. 3	7.64	10	-18.74	3.02	1	
Waimate	200	70.9	52.8	61.8	+1.6	89.6	18	42.8	3	2.08	11	-0.53	0.60	31	172
Naseby	2,300	74.8	44.4	59.6		93.3	21	28.3	3	2.22	12		0.45	12	
Oueenstown	1 100	76.8	50.4	63.6	+4.2	93.2	21	33.3	1	1.17	8	-1.86	0.48	26	300
Cromwell	720	80.6	53 · 1	66.8	+4.7*	97.8	21	38.0	3	1.10	7	-0.68*	0.33	26	
Ophir	1,000	79.6	48.0	63 · 8	+3.6	95.4	21	30.8	3	2.30	8	+0.46	1.10	10	1
Moa Creek	1,400	77.0	45.2	61.1		93.4	21	31.5	4, 7	2.12	8		0.92	11	
Earnscleugh	500	78.0	49.5	63 · 8	+2.8*	97.0	21	38.0	4, 7	2.20	8	+0.58*		11	1 ::
Waipiata	1,550	75.0	50.4	62.7	+4.7	92.0	21	36.0	8	2.22	9 8	+0.21	1.21	12	258
Alexandra		79.0	53.9	66.4	+4.7	97.0	21	42.0	3	2.55	10	+0.71	0.88	11 10	284
Garston		75.4	46.8	61.1		91.8	21 19	$32.9 \\ 31.0$	6 4	4·06 2·73	10	+0:95*		13	• •
Roxburgh Hydro	350	76.3	49.0	62.6	1	95.5	18	36.8	6	2.46	10	+0.93	0.92	26	
Mid Dome	1,252	74·2 68·8	48·7 48·2	61 · 4 58 · 5	••	89.2	18	35.3	6	3.34	12	+0.62*		26	
Moa Flat, West Otago	1 00	71.5	50.1	60.8	+3:0*		18	35.8	6	2.03	10	-0.35*		12	248
Taieri	ءَ ا	69.1	53.3	61.2	+3.0	88.3	18	42.0	6	1.70	10	+1.03	0.41	1 2	239
Musselburgh, Dunedin	550	71.9	49.9	60.9	130	91.8	18	38.0	7	3.82	9	1	1.62	12	
H . O	245	73.5	50.6	62.0	+4.0	95.0	18	40.0	3	3.74	9	+0.66	1.66	12	
	240	73.8	50.9	62.4	+4.0*		18	40.0	3	4.04	10	+0.96	2.05	12	242
~ · ·	100	70.5	48 4	59.4	+2.3*		18	38.8	7	2.45	9	-0.72		26	252
Pebbly Hills	150	72.6	49.5	61.0	1	94.0	18	40.0	1, 28	2.85	9	-0.73*	0.72	29	1
Invercargill	0	68.9	51.9	60.4	+3.2	87.8	18	41.2	6	2.67	9	-1.14	0.55	1	
Invercargill Airfield		67.6	49.2	58.4	+2.2*		18	39.1	6	2.66	10	-1.07	0.56	1	235
ALL VIEW SILL VIEW III	J			•		RETU	IRNS								
Paerata, Dec 1958	150	71-3	55.7	63.5	1 +1.5*	76.4	19	46.6	31	6.31	15	+3.67	1.50	8	
Waerengaokuri, Dec 1958		70.9	55.6	63 · 2	+3.4	79.8	29	44.4	6	3.50		+0.75	1	15	1
Oueenstown, Dec 1958	1 100	69.6	49.5	59.6	+1.7	78.6	10	41.8	20	4.15	13	+1.65	1 · 44	12	233
Musselburgh, Dec 1958	5	64 · 4	50.0	57.2	+0.4*	78.8	30	42.8	6	2.85	15	-0.03	0.73	16	190
Gore, Dec 1958	240	68.2	47.5	57.8	+1.1	77.0	4, 25	38.0	6, 9	3.18	8	+0.10	1.18	22	182

Note—At stations where departures from normal have an asterisk, the temperature record has been maintained for less than 10 years, the rainfall record for less than 20 years. Rainfall normals have been revised and now refer to the standard period 1921–50. Where observations are not available for the whole period, or where the site of the rain gauge has been changed, the normals are partly interpolated.

Notes on the Weather for January 1959

General: It was a month of very warm and mainly settled weather. As in the previous four months, it was wetter and more cloudy in the north than in the south. Dairy production was maintained at a high level in the North Island, but in places the humid conditions have caused blight damage in potato and tomato crops. It has not been a good season for fat lamb production, growth being too abundant in the North Island, while serious feed shortages developed in Marlborough and North Canterbury.

Rainfall: Rainfall was below average over the South Island (except Central Otago) and in eastern districts from Wairarapa to Gisborne. About the west of the Southern Alps and in most of Nelson and Marlborough it was only a third of the normal value.

It was twice as wet as usual in northern Northland and the Wanganui-Manawatu area, and for Wanganui City with 7.43 in. it was the wettest January on record.

On the 31st a violent thunderstorm associated with a vigorous cold front brought unusually heavy hail to South Canterbury, causing severe local damage to wheat, vegetable crops, and glass houses. General: It was a month of very warm and mainly settled weather.

houses.

Temperatures: As in the three previous months, temperatures were above normal over the whole country. Departures amounted mainly to three degrees but were somewhat higher in the central high country of the North Island and in Central Otago.

Highest temperatures were recorded between the 17th and the 27th. During this period the maximum temperature recorded at many places east of the main ranges exceeded 95°F, the highest being 99° at Ashburton on the 18th.

Streking Surphine showed great variations from the average

being 99° at Ashburton on the 18th.

Sunshine: Sunshine showed great variations from the average.

Western districts as far north as Manawatu and Otago and Southland were favoured with 30 to 90 hours more sunshine than usual. It was the sunniest January on record for Hokitika, Queenstown, Alexandra, and Dunedin.

On the other hand, in the Auckland and Hawke's Bay Provinces sunshine was below average by 30 to 100 hours. The lowest value recorded was 143 hours at Kerikeri, Bay of Islands.

Weather Sequence: On the first two days of the month a deep depression passed far to the south, and the associated trough of low pressure moved over the country. There was some rain in most districts as far north as Manawatu, and also in Northland. From the 3rd to the 5th an anticyclone covered New Zealand, bringing fine weather apart from a few showers in Waikato and on the Contents of the second Canterbury coast.

Pressures remained high to the south and east, while a depression Pressures remained high to the south and east, while a depression over the north Tasman Sea moved very slowly south-eastward. From the 6th to the 9th the moist north-easterly airstream brought considerable rain to Northland. By the 10th a trough of low pressure had reached the South Island, and during its slow northward movement over the next two days rain became general, where the total to the 15th the trough, still very active, continued northeastwards across the North Island followed by a change to south-westerly winds and improved weather.

From the 16th to the 25th pressures were high as two anticyclones.

From the 16th to the 25th pressures were high as two anticyclones in succession crossed the country. The weather was fine, apart from a few showers about Hawke's Bay on the 19th and between Timaru and Wellington on the 22nd and 23rd. Temperatures were very warm.

From the 26th to the 28th a cold front moved slowly northwards over the South Island accompanied by a broad band of rain. Conditions also began to deteriorate in the north with the approach of a tropical storm. Continuing its slow northward passage the front became even more active, but the tropical storm had almost lost its identity by the time it crossed the Auckland Province on the 30th. Under their combined influence, however, there was general rain over the North Island on the 29th and 30th.

On the last day of the month a vigorous cold front brought some heavy showers from Invercargill up the east coast of the South Island to Wellington. Violent thunderstorms with heavy hail were reported in parts of Canterbury.

M. A. F. BARNETT, Director.

(N.Z. Met.S.Misc. Pub. 107)

Decisions Under the Customs Acts

The following decisions in interpretation of the Customs Tariff are published for public information:

PART I—DECISIONS IN INTERPRETATION OF THE TARIFF

Tariff Item No.	Decision			Record No.
100 (1)	ANTISEPTICS— Octaphen Tyres, pneumatic rubber, etc.— Tyres of the following sizes, etc.—			271-4/218/6
348 (1)	Size of the following sizes, etc.— Size of tyre Weight not to exceed 11 x 32 (4 ply) 112 lb 11 x 32 (6 ply) 140 lb	••		271–11/31/5
		B.P.	General	
148 (3)	Paints— Pigments in aqueous dispersion declared— (a) By a manufacturer for use by him only for approved purposes, or,	3%	25%	271-3/134/7
	(b) By an importer for sale by him only to manufacturers for use by them for approved purposes— Approved for the manufacture of— (1) Paints (2) Timber stains (3) Leather finishes (4) Printing inks			
148 (3)	Sporting requisites— The following note is to be added to the decision on shafts of approved descriptions, etc., for use in making golf clubs: NOTE—The importer of the shafts need not be the manufacturer of the heads: He must, however, use heads which have been manufactured in New Zealand in accordance with the conditions set out in			271–13/7
148 (3)	the decision. Tanners', etc., materials— Albumen, egg, when declared by a manufacturer for use by him only as an ingredient in leather finishes.	3%	3%	271-9/5/55
48 (3)	Veterinary medicines— The following substances, etc., for use only in making veterinary medicines— Approved Piperazine/carbon bisulphide			271-4/294/3

PART II-INDEX TO DECISIONS

Tarif	f Item No.	Goods
100 (1)	Antiseptics	Octaphen Pigments—
448. (3)	Paints	Leather finishes.
448 (3)	Paints	Printing ink manufacture. Piperazine/carbon bisulphide.
448 (3)	Veterinary	Piperazine/carbon bisulphide.

PART III—CANCELLED DECISIONS

Tariff Item No.			Decision
448 (3) 448 (3)	Paints Tanners'	••	Pigments in aqueous dispersion for timber (see revised decision). Albumen, egg comptroller (see revised decision).

Wholesalers' Licences Under the Sales Tax Act 1932–33 Granted, Surrendered, or Revoked

PURSUANT to the Sales Tax Act 1932-33, the Comptroller of Customs hereby gives notice that licences to act as wholesalers have been granted to the licensees mentioned in the First Schedule hereto, and that licences to act as wholesalers granted to the licensees mentioned in the Second Schedule hereto have been surrendered or revoked.

FIRST SCHEDULE

	CHEDULE	
LICENCES	GRANTED	7571.5-4
Name of Licensee	Licence Operative From	Place at Which Business is Carried on
Ariki Jewellery Co. Ltd	19/1/59	Blenheim.
Chem Industries (N.Z.) Ltd. Continental Art Products (Raymond Francis Grigg trading	1/1/59	Lower Hutt
as)	1/1/59	Auckland
Continental Bags (N.Z.) (Joseph Steven Feredoes trading as) Coughlan, Daniel Coxon and Williams Ltd.	1/12/58 1/11/58 15/8/58	Auckland Wairoa Levin
Cozy Cages (William Middle- miss trading as)	1/1/59	Palmerston North
Dominion Food Products Ltd. Double Six Products Ltd Duval, Paul (N.Z.), Pty. Ltd.	1/12/58 12/1/59 1/10/58	Levin Auckland Auckland
E.C.C. (Transformers and Controls) Ltd Elliott, Shirley Kenrid	27/11/58 30/9/58	Wellington Auckland
Falcon Press Ltd Freeth Bros. (Albert Leonard Freeth and Henry Richard Freeth trading as)	1/12/58 1/11/58	Henderson Koromiko
Glausiuss, G. Co. (George		
Alexander Glausiuss trading as)	12/1/59	Christchurch
Downie trading as)	1/12/58	Auckland
Hutton, J. C. (N.Z.) Ltd	1/12/58	(Whangarei { Auckland (Hamilton
Metropolitan-Vickers (N.Z.) Ltd	1/1/59*	Wellington Auckland Christchurch
News Advertising and Publishing Co. Ltd	17/11/58	Christchurch
Playtime Products (John Alfred Downes trading as)	1/1/59	Waikari
Savarin Continental Sweets Ltd. Sew Hoy and Sons Ltd	1/1/59 1/11/58	Auckland Dunedin

SECOND SCHEDULE

1/12/58

Wanganui

1/1/59 Wellington

LICENCES SURRENDERED OR REVOKED

Titian Pottery Ltd.

V.P.M. Products (Boyd Ewen Marshall and Jim Van Praag

. .

Tyler, Henry

trading as)

LICENCES SURRENDERED OR REVOKED						
Name of Licensee	Licence Cancelled From	Business was				
Couling Bros. Ltd Coxon and Williams Ltd	31/12/58 14/8/58	Christchurch Wellington				
Dowker Advertising Ltd Dunsheath Machinery Co. Ltd. Duval, Paul (N.Z.) Pty. Ltd.		Wellington Auckland Wellington				
E.C.C. Ltd	26/11/58	Wellington				
Falcon Press (Jack Morris trading as)	30/11/58	Henderson				
Glausiuss, George Alexander	12/1/59	Christchurch				
Halsey Confectionery (Henry John Ellis trading as) Hutchison, A. C. and Co. Ltd.		Christchurch Christchurch				
Jolly Toyland (Zoltan Ladanyi trading as)	1/10/58	Christchurch				

SECOND SCHEDULE—continued

LICENCES SURRENDERED	OR REVOKED-continued			
Name of Licensee	Cancelled	Place at Which Business was Carried On		
Keith, K. A K. L. Packing Co. Ltd	17/11/58 30/11/58	Auckland Auckland		
Lambourne Chair Co	31/5/58	Auckland		
McDonald Ice Cream Mfg. Co. Ltd	30/11/58 31/12/58	Auckland Hamilton Wellington Christchurch		
Omega Trading Co. Ltd	31/12/58	Lower Hutt		
Pacific Engineering Ltd	31/12/58	Wellington		
Sew Hoy	31/10/58 31/10/58 17/11/58	Auckland		
Corr	GENDUM			

In the notice in *Gazette* No. 3 of 22 January 1959, page 65, under the heading "Wholesalers Licences Under the Sales Tax Act 1932–33, Granted, Surrendered, or Revoked" *for* the words "Mauri Bros. and Thomson (N.Z.) Ltd. 23/10/63 Auckland", *read* "Mauri Bros. and Thomson (N.Z.) Ltd. 23/10/53 Auckland".

Dated at Wellington this 13th day of February 1959.

E. S. GALE Comptroller of Customs.

Specifications Declared to be Standard Specifications

Pursuant to the Standards Act 1941 and the regulations made thereunder, the Minister of Industries and Commerce, on 12 February 1959, declared the under-mentioned specifications to be standard specifications. Price of Conv

	11100	JI COP
Number and Title of Specification	(Post	
<u>-</u>		d.
N.Z.S.S. 1429: 1959: Colour code for resistors for telecommunication purposes; being B.S. 1852: 1952	. 2	6
N.Z.S.S. 1437: 1959: Preferred values and associated tolerances for resistors and capacitors for telecommunication equipment; being B.S.	;	
2488 • 1054	2.	6

Application for copies should be made to the N.Z. Standards Institute, Hamilton Chambers, 201 Lambton Quay (P.O. Box 195), Wellington C.1.

Dated at Wellington this 16th day of February 1959.

E. G. HEGGIE, Acting Executive Officer, Standards Council.

Specification Declared to be a Standard Specification

PURSUANT to the Standards Act 1941 and the regulations made thereunder, the Minister of Industries and Commerce, on 10 February 1959, declared the undermentioned specification to be a standard specification:

Number and Title of Specification: N.Z.S.S. 285: 1959: Asbestos cement pressure pipes; being B.S. 486: 1956 (amended to meet New Zealand requirements). 486: 1956

Application for copies should be made to the N.Z. Standards Institute, Hamilton Chambers, 201 Lambton Quay (P.O. Box 195), Wellington C. 1.

Dated at Wellington this 13th day of February 1959.

E. G. HEGGIE, Acting Executive Officer, Standards Council.

The Standards Act 1941—Draft Amendment D. 5770 to (N.Z.S.S. 169): Classification and Grading of New Zealand Building Timbers (National Grading Rules)

Pursuant to subsection (3) of section 8 of the Standards Act 1941, notice is hereby given that the above draft amendment to N.Z.S. 169 is being circulated.

All persons who may be affected by this amendment and who desire to comment thereon may, on application, obtain copies free of charge from the N.Z. Standards Institute, 201 Lambton Quay (P.O. Box 195), Wellington C. 1.

The closing date for the receipt of comment is 15 April 1959.

Dated at Wellington this 12th day of February 1959.

E. G. HEGGIE, Acting Executive Officer, Standards Council.

Amendment of Standard Specification

Pursuant to the Standards Act 1941 and regulations made thereunder, the Minister of Industries and Commerce, on 10 February 1959, amended the undermentioned standard specification by the incorporation of the amendment shown hereunder:

Number and Title of Specification: N.Z.S.S. 285: 1959: Asbestos cement pressure pipes; being B.S. 486: 1956 (amended to meet New Zealand requirements).

Amendment: No. 1 (Ref. No. PD 2877, 14 August 1957).

Price of Copy (Post Free): 4s. 6d.

Application for copies of the standard specification so amended should be made to the N.Z. Standards Institute, Hamilton Chambers, 201 Lambton Quay (P.O. Box 195), Wellington C. 1. Copies of the amendment will be supplied, free of charge, upon request.

Dated at Wellington this 13th day of February 1959.

E. G. HEGGIE. Acting Executive Officer, Standards Council.

Notifying the Vesting of Public Reserves in the Crown

PURSUANT to section 13 of the Land Subdivision in Counties Act 1946, it is hereby notified that the lands described in the Schedule hereto have been vested in Her Majesty for the purposes specified and from the dates shown at the end of the respective descriptions.

SCHEDULE

NORTH AUCKLAND LAND DISTRICT

Lot 19, D.P. 45570 (Town of Raumanga Extension No. 41),

Lot 19, D.P. 45570 (Town of Raumanga Extension No. 41), part Tokitaruna Block, situated in Block XII, Purua Survey District: Area, 1 acre 1 rood 10 perches, more or less. Part C.T. 766/111, limited. Recreation. 18 July 1958.

Lot 18, D.P. 45570 (Town of Raumanga Extension No. 41), part Tokitaruna Block, situated in Block XII, Purua Survey District: Area, 9:2 perches, more or less. Part C.T. 766/111, limited. Road. 18 July 1958.

Lot 23, D.P. 46045 (Town of Tamaki Extension No. 207), part Allotment 57, Pakuranga Parish, situated in Block X, Rangitoto Survey District: Area, 2 roods, more or less. Part C.T. 1518/50. Recreation. 16 September 1958.

Liabilities

Lot 3, D.P. 46093 (Town of Takapuna Extension No. 410), part Allotment 238, Takapuna Parish, situated in Block VIII, Waitemata Survey District: Area, 1 rood 30 perches, more or less. Part C.T. 21/205, Recreation. 11 September 1958.

Lot 5, D.P. 45734 (Town of Waipu Extension No. 32), part Allotment 3, Waipu Parish, situated in Block III, Waipu Survey District: Area, 1 acre 2 roods 35 perches, more or less. Part C.T. 531/250. Esplanade. 16 September 1958.

Lot 167, D.P. 45744 (Town of Swanson Extension No. 110), part Allotment 6A, Waipareira Parish, situated in Block XIV, Waitemata Survey District: Area, 29·1 perches, more or less. Part C.T. 1513/85. Road. 9 September 1958.

Lot 41, D.P. 46114 (Town of Birkenhead Extension No. 120), part Allotment 214, Takapuna Parish, situated in Block VIII, Waitemata Survey District: Area, 37·3 perches, more or less. Part C.T. 939/272. Road. 2 September 1958.

Lot 75, D.P. 45530 (Town of Henderson Extension No. 297), part Allotment 6, Waipareira Parish, situated in Block XIV, Waitemata Survey District: Area, 1 acre 3 roods 19 perches, more or less. Part C.T. 103/269. Recreation. 31 October 1958.

Lot 76, D.P. 45530 (Town of Henderson Extension No. 297).

October 1958.
Lot 76, D.P. 45530 (Town of Henderson Extension No. 297), part Allotment 6, Waipareira Parish, situated in Block XIV, Waitemata Survey District: Area, 31.5 perches, more or less. Part C.T. 103/269. Road. 31 October 1958.
Lot 77, D.P. 45530 (Town of Henderson Extension No. 297), part Allotment 6, Waipareira Parish, situated in Block XIV, Waitemata Survey District: Area, 33.4 perches, more or less. Part C.T. 103/269. Road. 31 October 1958.
Lot 100, D.P. 46129 (Town of Whangaparoa Extension No. 31), part Allotment 17, Waiwera Parish, situated in Block IV, Tiritiri Survey District: Area, 2 roods 9.2 perches, more or less. Part C.T. 1165/89. Road. 24 October 1958.
Lot 1, D.P. 46137 (Town of Waimarie Extension No. 30), part Allotment 13, Waipareira Parish, situated in Block VI, Waitemata Survey District: Area, 1 acre and 18.9 perches, more or less. Part C.T. 479/215. Recreation. 20 October 1958.

Lot 2, D.P. 46259 (Town of Henderson Extension No. 331), part Allotment 6, Waipareira Parish, situated in Block XIV, Waitemata Survey District: Area, 32·1 perches, more or less. Part C.T. 1010/91. Recreation. 7 October 1958.

Lot 1, D.P. 46259 (Town of Henderson Extension No. 331), part Allotment 6, Waipareira Parish, situated in Block XIV, Waitemata Survey District: Area, 29·3 perches, more or less. Part C.T. 1010/91. Road. 7 October 1958.

Assets

Dated at Wellington this 11th day of February 1959.

D. N. R. WEBB, Director-General of Lands.

315,060 13 6 128.390 4 10

37,000,888 17 2

13,569,497

42,128,390 388,767 11

RESERVE BANK OF NEW ZEALAND

STATEMENT OF ASSETS AND LIABILITIES OF THE RESERVE BANK OF NEW ZEALAND AS AT THE CLOSE OF BUSINESS ON Wednesday, 11 February 1959

	£	s. d.	8. Reserve—
2. General Reserve Fund	1,500,000	0 0	(a) Gold
3. Bank notes	75,054,925	10 0	(b) Sterling exchange
4. Demand liabilities—			(c) Gold exchange
(a) State—			(d) Other exchange
(i) Government marketing			9. Subsidiary coin
accounts	151,423	3 10	10. Discounts—
(ii) Other	9,448,271	7 10	(a) Commercial and ag
(b) Banks	57,744,178	11 1	(b) Treasury and local
(c) Other—			11. Advances—
(i) Marketing organisations	289,706	9 7	(a) To the State or
(ii) Other demand liabilities	380,913	1 11	takings—
5. Time deposits			(i) Government
6. Liabilities in currencies other than New			accounts
Zealand currency	7,516,007	13 5	(ii) For other put
7. Other liabilities	8,156,521	14 6	(b) To other public au
	, ,		(c) Other—
·	•		(i) Marketing org
			(ii) Other advance
			12. Investments—

575,846 8 11 mercial and agricultural bills sury and local body bills the State or State undertakings-

Government marketing accounts For other purposes other public authorities

Marketing organisations
Other advances 36,614,704 16

(a) Sterling (b) Other 13. Bank buildings 14. Other assets— (a) Gold (b) Other

22,807,997 0 5,848,080 10 11 992,714 1 4

> £160,241,947 12 H. M. IBELL, Deputy Chief Accountant.

Mining Privileges Struck Off the Register

£160,241,947 12

PURSUANT to section 188 of the Mining Act 1926, I hereby give notice that the mining privileges mentioned in the Schedule hereto have been struck off the Register.

Dated at Waihi this 12th day of February 1959.

R. A. NOTTLE, Mining Registrar.

~~~	
SCH H	DULE
OCILL	

				111				
Licence No.	Date	Nature of Mining	Privilege			Locality		Registered Holder
7408 17125 13295	17/8/1910 26/8/42 2/12/24	Residence site licence Residence site licence Residence site licence	••	••	Waikino Waikino Waihi	••	••	Christopher John Hall Lauretta Alice May Matthews William McCarthy
(Mines 10/5)	(6)							

Notice Under the Regulations Act 1936

PURSUANT to the Regulations Act 1936, no	Date	Price		
Authority for Enactment	Short Title or Subject-matter	Serial Number	of Enactment	(Postage Free)
• • • • • • • • • • • • • • • • • • •	Royal Warrant as to the Queen's Medal for Champion Shots of the New Zealand Naval Forces	1959/13	••	6d.
Royal Warrant, Statutory Regulation	Queen's Medal for Champion Shots of the New Zealand Naval Forces Regulations 1958	1959/14	9/7/58	6d.
1959/13 Scientific and Industrial Research Act 1952	Revocation of Aeronautical Research Scholarship Regulations 1951	1959/15	18/2/59	6d.
Civil Aviation Act 1948	Aeronautical Research Scholarship Regulations	1959/16	18/2/59	6d.
Cook Islands Act 1915 Samoa Act 1921	Cook Islands Treasury Regulations 1959 Rules of the High Court of Western Samoa 1959	1959/17 1959/18	18/2/59 18/2/59	9d. 2s. 9d.

Copies can be purchased from the Government Printer, Publications Branch, Lambton Quay, Wellington. Prices for quantities supplied on application. Copies may be ordered by quoting serial number. R. E. OWEN, Government Printer.

# BANKRUPTCY NOTICES

# In Bankruptcy-Supreme Court

FREDERICK LEONARD MARTIN, of 5 Camden Road, Sandringham, painter, was adjudged bankrupt on 10 February 1959. Creditors' meeting will be held at my office on Tuesday, 24 February 1959, at 10.30 a.m.

T. C. DOUGLAS, Official Assignee.

Fourth Floor, Dilworth Building, Customs Street East, Auckland C. 1.

#### In Bankruptcy-Supreme Court

GEORGE WILLIAMS, of Ascot House, 108 Ponsonby Road, carpenter, was adjudged bankrupt on 13 February 1959. Creditors' meeting will be held at my office on Wednesday, 25 February 1959, at 2.15 p.m.

T. C. DOUGLAS, Official Assignee.

404 Dilworth Building, Customs Street East, Auckland C. 1.

#### In Bankruptcy-Supreme Court

THOMAS GARRY O'ROURKE, of R.D. 1, Pokeno, labourer, was adjudged bankrupt on 13 February 1959. Creditors' meeting will be held at my office on Wednesday, 25 February 1959, at 11.45 a.m.

T. C. DOUGLAS, Official Assignee.

404 Dilworth Building, Customs Street East, Auckland C. 1.

# In Bankruptcy-Supreme Court

James Strachan, of 8 Pitt Street, Auckland, manufacturer, was adjudged bankrupt on 13 February 1959. Creditors' meeting will be held at my office on Friday, 27 February 1959, at 2.15 p.m.

T. C. DOUGLAS, Official Assignee.

404 Dilworth Building, Customs Street East, Auckland C. 1.

# In Bankruptcy-Supreme Court

RAYMOND FRANCIS FITT, of 91 Market Road, Epsom, commission agent, was adjudged bankrupt on 13 February 1959. Creditors' meeting will be held at my office on Tuesday, 24 February 1959, at 2.15 p.m.

T. C. DOUGLAS, Official Assignee.

404 Dilworth Building, Customs Street East, Auckland C. 1.

# aptcy—Supreme Court

LILLIAN MAY ESTELLE JOHNSON, of 20 Torino Street, Tamaki, married woman, we adjudged bankrupt on 12 February 1959. Creditors' meeting will be held at my office on Wednesday, 25 February 1959, at 10.30 a.m.

T. C. DOUGLAS, Official Assignee.

Fourth Floor, Dilworth Building, Customs Street East, Auckland C. 1.

# In Bankruptcy-Supreme Court

James Edward Stevens, of 78 Hauraki Street, Birkenhead, painter, was adjudged bankrupt on 12 February 1959. Creditors' meeting will be held at my office on Friday, 27 February 1959, at 10.30 a.m.

T. C. DOUGLAS, Official Assignee.

Fourth Floor, Dilworth Building, Customs Street East, Auckland C. 1.

### In Bankruptcy-Supreme Court

RONALD WILFRED BEET, of Te Awamutu, painter, was adjudged bankrupt on 9 Februrary 1959. Creditors' meeting will be held at the Courthouse, Te Awamutu, on Friday, 20 February 1959, at 10 a.m.

C. P. SIMMONDS, Official Assignee. Courthouse, Hamilton.

GEORGE EDWARD FREESTONE, of Otorohanga, carpenter, was adjudged bankrupt on 9 February 1959. Creditors' meeting will be held at the Courthouse, Hamilton, on Monday, 23 February 1959, at 10 a.m.

In Bankruptcy—Supreme Court

C. P. SIMMONDS, Official Assignee. Courthouse, Hamilton.

# In Bankruptcy-Supreme Court

LEONARD MAYNARD DICKENS, of Rotorua, painter, was adjudged bankrupt on 6 February 1959. Creditors' meeting will be held at the Courthouse, Rotorua, on Friday, 20 February 1959, at 10.30 a.m.

S. H. FITCHETT, Official Assignee.

Courthouse, Rotorua.

#### In Bankruptcy-Supreme Court

DUDLEY LAURENCE BUSTIN, formerly of Havelock North, pie cart proprietor, now of Feilding, salesman, was adjudged bankrupt on 10 February 1959. Creditors' meeting will be held at the Courthouse, Hastings, on Thursday, 19 February 1959, at 10 a.m.

A. G. SMITH, Official Assignee.

Napier.

#### In Bankruptcy-Supreme Court

LAWRENCE ALBRIGHT, of Rakihau Place, Titahi Bay, painter, was adjudged bankrupt on 12 February 1959. Creditors' meeting will be held at 57 Ballance Street, Wellington, on Thursday, 26 February 1959, at 10.30 a.m.

J. LIST, Official Assignee.

Wellington, 12 February 1959.

#### In Bankruptcy-Supreme Court

RICHARD AINSLEE BARREIT, of 15 Reynolds Street, Taita, contractor, was adjudged bankrupt on 10 February 1959. Creditors' meeting will be held at 57 Ballance Street, Wellington, on Tuesday, 24 February 1959, at 10.15 a.m.

J. LIST. Official Assignee.

Wellington, 10 February 1959.

#### In Bankruptcy-Supreme Court

Leo Raymond Dare, of Gowan Bridge, sawmiller, was adjudged bankrupt on 11 February 1959. Creditors' meeting will be held in my office, Magistrate's Court, Nelson, on Wednesday, 25 February 1959, at 2.15 p.m.

Nelson.

J. J. KING, Acting Official Assignee.

#### In Bankruptcy-Supreme Court

IAN STEWART GARDNER, of 53 Godley Avenue, Christchurch, cabinetmaker, was adjudged bankrupt on 12 February 1959. Creditors' meeting will be held at my office, Malings Building, 184 Oxford Terrace, Christchurch, on Wednesday, 25 February 1959, et 215 1959, at 2.15 p.m.

E. G. TYLER, Official Assignee.

Christchurch, 12 February 1959.

#### In Bankruptcy

NOTICE is hereby given that a dividend is payable in the under-mentioned estate on all proved claims:

Cook, Ernest Reid, of Christchurch, scrap metal merchant. First and final dividend of 20s. in the pound, plus 5 per cent interest.

E. G. TYLER, Official Assignee.

184 Oxford Terrace, Christchurch, 16 February 1959.

### In Bankruptcy-Supreme Court

Notice is hereby given that a supplementary dividend of 2½d. in the pound is now payable on all proved claims in the estate of Louis Joseph Wareing, late of Temuka, farmer (deceased).

P. W. J. COCKERILL, Official Assignee.

Courthouse, Timaru.

#### LAND TRANSFER ACT NOTICES

EVIDENCE of the loss of the certificates of title, described in the Schedule hereunder written, having been lodged with me together with applications for the issue of new certificates of title in lieu thereof, notice is hereby given of my intention to issue such new certificates of title on the expiration of 14 days from the date of the *Gazette* containing this notice.

#### **SCHEDULE**

CERTIFICATE of title, Volume 1399, folio 24, for 26 acres 35·3 perches, more or less, being Lot 82, Deposited Plan 39396, and being part Allotment 189, Parish of Takapuna, in the name of Excavating Contractors Ltd., a duly incorporated company having its registered office at Auckland. (K. 69241.)

Certificate of title, Volume 963, folio 221, for 1 rood, more or less, situated in Block XIV, Rotoiti Survey District, being Lot 69, Deposited Plan 36536, and being part Owhata No. 4A, No. 2 Block, in the name of Te Puke Sawmills Co. Ltd., a duly incorporated company having its registered office at Auckland. (S. 155261) (S. 155261.)

Dated at the Land Registry Office, Auckland, this 13th day of February 1959.

W. A. DOWD, District Land Registrar.

EVIDENCE having been furnished of the loss of the outstanding duplicate of certificate of title, Volume 54, folio 55 (Nelson Registry), in the name of Magnus Allan Batchelor, of Nelson, retired cab driver, for part of Section 664, in Waimea Road, City of Nelson, and application 68027 having been made to me to issue a new certificate of title in lieu of the said certificate of title. I hereby give notice of my intention to issue such of title, I hereby give notice of my intention to issue such new certificate of title on the expiration of 14 days from the date of the Gazette containing this notice.

Dated this 13th day of February 1959, at the Land Registry Office, Nelson.

F. BRYSON, District Land Registrar.

EVIDENCE having been furnished of the loss of the outstanding duplicate of certificate of title, Volume 9, folio 199 (Nelson Registry), in the name of Ellen O'Neill, late of Westport, widow, now deceased, as administratrix of the estate of William O'Neill, late of Westport, railway servant, deceased, for 1 rood, more or less, being section 584, corner of Peel and Bentham Streets, Town of Westport, and application 68045 having been made to me to issue a new certificate of title in lieu of the said certificate of title, I hereby give notice of my intention to issue such new certificate of title on the expiration of 14 days from the date of the Gazette containing this notice.

Dated this 16th day of February 1959, at the Land Registry Office, Nelson.

F. BRYSON, District Land Registrar.

EVIDENCE of the loss of certificate of title, Volume 342, folio 48 (Canterbury Registry), for 22 8/10 perches, or thereabouts, situated in the City of Christchurch, being part of Lot 54 on Deposited Plan No. 783, part of Rural Section 32589, in the names of Alexander Caldwell McClea, of Christchurch, hotelkeeper, and Alfreda Kate McClea, his wife, as tenants in common in equal shares, having been lodged with me together with an application for the issue of a new certificate of title in lieu thereof, notice is hereby given of my intention to issue lieu thereof, notice is hereby given of my intention to issue such new certificate of title upon the expiration of 14 days from the date of the Gazette containing this notice.

Dated this 13th day of February 1959 at the Land Registry Office, Christchurch.

L. H. McCLELLAND, District Land Registrar.

#### ADVERTISEMENTS

#### THE COMPANIES ACT 1955, SECTION 336 (6)

NOTICE is hereby given that the name of the under-mentioned company has been struck off the Register and the company dissolved:

George and Ferguson Ltd. T. 1935/16.

Given under my hand at New Plymouth this 9th day of February 1959.

O. T. KELLY, District Registrar of Companies.

#### THE COMPANIES ACT 1955, SECTION 336 (6)

NOTICE is hereby given that the name of the under-mentioned company has been struck off the Register and the company dissolved:

Egmont Trade Association Ltd. T. 1929/28.

Given under my hand at New Plymouth this 4th day of February 1959.

O. T. KELLY, District Registrar of Companies.

#### THE COMPANIES ACT 1955, SECTION 336 (6)

NOTICE is hereby given that the names of the under-mentioned companies have been struck off the Register and the comcompanies have panies dissolved:

Kathleen Court Ltd. W. 1932/180. J. A. Gannon and Son Ltd. W. 1942/23. J. A. Gannon and Son Ltd. W. 1949/378. Susan Small (N.Z.) Ltd. W. 1951/251. Nixons N.Z. Ltd. W. 1954/345. Grand National Hotel Ltd. W. 1955/107.

Dated at Wellington this 11th day of February 1959.

K. L. WESTMORELAND, Assistant Registrar of Companies.

#### THE COMPANIES ACT 1955, SECTION 336 (6)

NOTICE is hereby given that the name of the under-mentioned company has been struck off the Registrar and the company dissolved:

Clark and Stock Ltd. C. 1925/17.

Given under my hand at Christchurch this 13th day of February 1959.

L. H. McCLELLAND, District Registrar of Companies.

### THE COMPANIES ACT 1955, SECTION 336 (3)

Take notice that, at the expiration of three months from the date hereof, the name of the under-mentioned company will, unless cause is shown to the contrary, be struck off the Register and the company dissolved:

W. Barnett and Co. Ltd. C. 1945/9.

Given under my hand at Christchurch this 13th day of February 1959.

L. H. McCLELLAND, District istrar of Companies.

# THE COMPANIES ACT 1955, SECTION 336 (6)

TAKE notice that the name of the undermentioned company has been struck off the Register and that the company has been dissolved:

Reid Books Ltd. 1956/24.

Dated at Dunedin this 9th day of February 1959.

H. F. FOUNTAIN, Assistant Registrar of Companies.

#### THE COMPANIES ACT 1955, SECTION 336 (6)

TAKE notice that the name of the under-mentioned company has been struck off the Register and that the company has been dissolved:

Hudson and Erskine Ltd. 1947/4.

Dated at Dunedin this 11th day of February 1959.

H. F. FOUNTAIN, Assistant Registrar of Companies.

# THE COMPANIES ACT 1955, SECTION 336 (3)

TAKE notice that, at the expiration of three months from the date hereof, the name of the under-mentioned company will, unless cause is shown to the contrary, be struck off the Register and the company will be dissolved:

J. H. Cameron Ltd. 1957/72.

Dated at Dunedin this 11th day of February 1959.

H. F. FOUNTAIN, Assistant Registrar of Companies.

#### CHANGE OF NAME OF COMPANY

NOTICE is hereby given that "Moran Spencer Ltd." has changed its name to "S. Spencer Ltd.", and that the new name was this day entered on my Register of Companies in place of the former name.

Dated at Auckland this 2nd day of February 1959.

F. R. McBRIDE, Assistant Registrar of Companies. 182

#### CHANGE OF NAME OF COMPANY

NOTICE is hereby given that "Cambridge Engineering and Implement Co. Ltd." has changed its name to "Cambridge Properties Ltd.", and that the new name was this day entered on my Register of Companies in place of the former name.

Dated at Auckland this 2nd day of February 1959.

183 F. R. McBRIDE, Assistant Registrar of Companies.

#### CHANGE OF NAME OF COMPANY

NOTICE is hereby given that "Orr and Jones Holdings Ltd." has changed its name to "Papakura Plumbing Supplies Ltd.", and that the new name was this day entered on my Register of Companies in place of the former name.

Dated at Auckland this 2nd day of February 1959.

F. R. McBRIDE, Assistant Registrar of Companies. 184

# CHANGE OF NAME OF COMPANY

Notice is hereby given that "Blackmore and McGarvie Ltd." has changed its name to "Blackmore and Vincent Ltd.", and that the new name was this day entered on my Register of Companies in place of the former name.

Dated at Napier this 10th day of February 1959.

C. C. KENNELLY, District Registrar of Companies. 194

# CHANGE OF NAME OF COMPANY

Notice is hereby given that "Barlow Refrigeration Ltd." has changed its name to "C.H.B. Home Appliances Ltd.", and that the new name has this day been entered on my Register of Companies in place of the former name.

Dated at Napier this 11th day of November 1958.

C. C. KENNELLY, District Registrar of Companies. 181

#### CHANGE OF NAME OF COMPANY

NOTICE is hereby given that "Prujean and Unsworth Ltd." has changed its name to "Wairarapa Excavators Ltd.", and that the new name was this day entered on my Register of Companies in place of the former name. 1955/405.

Dated at Wellington this 12th day of February 1959.

K. L. WESTMORELAND, Assistant Registrar of Companies.

195

174

#### CHANGE OF NAME OF COMPANY

NOTICE is hereby given that "Q.E.D. Coal Co. Ltd." has changed its name to "Q.E.D. Transport Co. Ltd.", and that the new name was this day entered on my Register of Companies in place of the former name.

Dated at Wellington this 29th day of January 1959.

K. L. WESTMORELAND. Assistant Registrar of Companies.

#### CHANGE OF NAME OF COMPANY

NOTICE is hereby given that "Star Stores (North Island) Ltd." has changed its name to "Star-Taylor Foods Ltd.", and that the new name was this day entered on my Register of Companies in place of the former name.

Dated at Wellington this 6th day of February 1959.

R. F. HANNAN, Assistant Registrar of Companies.

#### CHANGE OF NAME OF COMPANY

NOTICE is hereby given that "Dennis Bros. Ltd." has changed its name to "M. M. Hibbard Ltd.", and that the new name was this day entered on my Register of Companies in place of the former name.

Dated at Christchurch this 2nd day of February 1959.

L. H. McCLELLAND, District Registrar of Companies.

### CHANGE OF NAME OF COMPANY

NOTICE is hereby given that "H. M. Galt Ltd." has changed its name to "Modern Motors (Invercargill) Ltd.", and that the new name was this day entered on my Register of Companies in place of the former name.

Dated at Invercargill this 4th day of February 1959.

E. H. DAVIS, Assistant Registrar of Companies.

#### COMPOST (DUNEDIN) LTD.

#### IN VOLUNTARY LIQUIDATION

Notice of Voluntary Winding-up Resolution

NOTICE is hereby given that at an extraordinary general meeting of the company duly convened and held on 30 December 1958, the following special resolution was duly passed:

"That the company be wound up voluntarily."

I. G. ELLIS, Liquidator. 172

# CORNER DAIRY AND STORE LTD.

#### IN VOLUNTARY LIQUIDATION

NOTICE is hereby given that, on Wednesday, the 4th day of February 1959, by entry in the minute book, pursuant to section 362 of the Companies Act 1955, Corner Dairy and Store Ltd., passed the following special resolution:

"1. That the company cannot by reason of its liabilities continue its business and that it is advisable to wind up and that the company be wound up voluntarily.

"2. That, in pursuance of section 285 of the Companies Act 1955, Mr M. J. Prosser, of Wellington, solicitor, be and he is hereby nominated as liquidator of the company."

Dated this 11th day of February 1959.

176 M. J. PROSSER, Liquidator.

#### AUSTIN AND HILL LTD.

#### IN VOLUNTARY LIQUIDATION

In the matter of the Companies Act 1955 and in the matter of Austin and Hill Ltd.

Notice is hereby given that, by an entry in its minute book signed in accordance with section 362 (1) of the Companies Act 1955, the above-named company on the 10th day of February 1959, passed a resolution for voluntary winding up and that a meeting of the creditors of the above company will accordingly be held at 2.15 p.m. on the 23rd day of February 1959 in the office of New Zealand National Creditmen's Association (Auckland Adjustments) Ltd., Third Floor, T. and G. Building, Wellesley Street, Auckland.

177

- 1. Consideration of the statement of the position of the company's affairs and list of creditors, etc. 2. Nomination of liquidator.
  - 3. Appointment of committee of inspection if thought fit.

Dated at Auckland the 10th day of February 1959.

C. AUSTIN, F. HILL, Directors.

#### THREE KINGS DAIRY LTD.

#### IN VOLUNTARY LIQUIDATION

In the matter of the Companies Act 1955 and in the matter of Three Kings Dairy Ltd.

NOTICE is hereby given that, by an entry in its minute book signed in accordance with section 362 (1) of the Companies Act 1955, the above-named company on the 10th day of February 1959 passed a resolution for voluntary winding up and that a meeting of the creditors of the above company will accordingly be held at 2.15 p.m. on the 26th day of February 1959 in the office of New Zealand National Creditmen's Association (Auckland Adjustments) Ltd., Third Floor, T. and G. Building, Wellesley Street, Auckland.

#### Business:

Consideration of the statement of the position of the company's affairs and list of creditors, etc.
 Nomination of liquidator.
 Appointment of committee of inspection if thought fit.

Dated at Auckland the 10th day of February 1959.

B. K. VITEZ, E. B. VITEZ, Directors. 178

#### DORNBUSCH AND CO. LTD.

#### In LIQUIDATION

#### Notice Calling Final Meeting

In the matter of the Companies Act 1955 and in the matter of Bruce Dornbusch and Co. Ltd. (in liquidation).

Notice is hereby given, in pursuance of section 281 of the Companies Act 1955, that a general meeting of the abovenamed company will be held at the registered office on the 4th day of March 1959, at 3.15 o'clock in the afternoon, for the purpose of having an account laid before it showing how the winding up has been conducted and the property of the company has been disposed of, and to receive any explanation thereof by the liquidator. thereof by the liquidator.

GORDON FRED LINDSAY, Liquidator.

Bank of New Palmerston North. Zealand Building, Rangitikei Street,

# J. TAIT LTD.

#### IN VOLUNTARY LIQUIDATION

#### Notice of Final Meeting of Members

Notice is hereby given, in pursuance of section 291 of the Companies Act 1955, that a general meeting of the abovenamed company will be held at the Chamber of Commerce Library, Oxford Terrace, Christchurch, on Friday, the 6th day of March 1959, at 9 o'clock in the forenoon, for the purpose of having an account laid before it showing how the winding up has been conducted and how the property of the company has been disposed of and to receive any explanation thereof by the liquidator by the liquidator.

Every member entitled to attend and vote at the meeting is entitled to appoint a proxy instead of him. A proxy need not also be a member. Proxies must be lodged at the office of the liquidator, 161 Hereford Street, Christchurch (P.O. Box 279), not later than 48 hours before the time of the meeting.

Dated at Christchurch this 17th day of February 1959. RUSSELL J. H. BOYD, Liquidator.

#### J. TAIT LTD.

#### IN VOLUNTARY LIQUIDATION

#### Notice of Final Meeting of Creditors

Notice of rindi Meeting of Creations

Notice is hereby given, in pursuance of section 291 of the Companies Act 1955, that a meeting of the creditors of the above-named company will be held at the Chamber of Commerce Library, Oxford Terrace, Christchurch, on Friday, the 6th day of March 1959, at 9.30 o'clock in the forenoon, for the purpose of having an account laid before it showing how the winding up has been conducted and how the property of the company has been disposed of and to receive any explanation thereof by the liquidator.

Forms of general and special provice have been miled to

Forms of general and special proxies have been mailed to all creditors. All proxies must be lodged at the office of the liquidator, 161 Hereford Street, Christchurch (P.O. Box 279), not later than 4 p.m., on Thursday, the 5th day of March 1959.

Dated at Christchurch this 17th day of February 1959.

200

RUSSELL J. H. BOYD, Liquidator.

# ADAMS AND HUGHES LTD.

#### IN LIQUIDATION

Notice of Last Day for Receiving Proofs

Name of Company: Adams and Hughes Ltd. (in liquidation). Address of Registered Office: Office of the Official Assignee, Greymouth.

Registry of Supreme Court: Greymouth.

Number of Matter: M. 829.

Last Day for Receiving Proofs: 5 March 1959.

Name of Liquidator: J. A. Tait.

Address: Supreme Court, Greymouth.

J. A. TAIT, Official Liquidator.

#### TUTURAU DAIRY CO. LTD.

#### In LIQUIDATION

# Notice of Voluntary Winding Up

NOTICE is hereby given that, at the annual meeting of the above company duly convened and held on 28 August 1957, the following special resolution was passed:

"(1) That the company be wound up voluntarily.
"(2) That Edward John Leitch, of Mataura, company secretary, be appointed liquidator of the company."

Dated 5 September 1957.

185

E. J. LEITCH, Liquidator.

# AUCKLAND CAMERA EXCHANGE AND CINE SUPPLIES LTD.

#### NOTICE OF RESOLUTION

#### Voluntary Winding Up

In the matter of the Companies Act 1955 and in the matter of Auckland Camera Exchange and Cine Supplies Ltd. (in receivership).

Notice is hereby given that by duly signed entry in the minute book of the company, pursuant to section 362 of the Companies Act 1955, the following extraordinary resolution was passed pursuant to section 268 (1) (c) of the Companies Act 1955.

"That, as the company cannot by reason of its liabilities continue its business, the company be wound up voluntarily."

Dated this 5th day of February 1959.

M. J. WARBRICK, Liquidator.

# AUCKLAND CAMERA EXCHANGE AND CINE SUPPLIES LTD.

# NOTICE TO CREDITORS TO PROVE DEBTS OR CLAIMS

In the matter of the Companies Act 1955 and in the matter of Auckland Camera Exchange and Cine Supplies Ltd. in receivership and in liquidation).

Notice is hereby given that the undersigned, the liquidator of Auckland Camera Exchange and Cine Supplies Ltd., which is being wound up voluntarily, does hereby fix the 6th day of March 1959 as the day on or before which the creditors of the company are to prove their debts or claims, and to establish any title they may have to priority under section 308 of the Companies Act 1955, or to be excluded from the benefit of any distribution made before the debts are proved or, as the case may be, from objecting to the distribution.

Dated this 5th day of February 1959.

M. J. WARBRICK, Liquidator.

# LOWE AND EDWARDS LTD.

# MEMBERS VOLUNTARY WINDING UP

NOTICE is hereby given that at a special meeting of share-holders held at Tokoroa on the 9th day of February 1959, it was resolved as a special resolution, that the company be

wound up voluntarily.

It was further resolved that Peter Watson Grayburn, public accountant, of Tokoroa, is hereby appointed liquidator. 173

P. W. GRAYBURN, Secretary.

# STRATFORD POULTRY AND WINTER SHOW ASSOCIATION INCORPORATED

#### NOTICE OF WINDING-UP ORDER

Name of Incorporated Society: The Stratford Poultry and Winter Show Association (Incorporated).

Address of Registered Office: The office of Malone, King, Tyrer, and Co., Solicitors, Stratford.

Registry of Supreme Court: New Plymouth.

Number of Matter: M. 2972.

Date of Order: 13 February 1959.

Date of Presentation of Petition: 14 January 1959.

198

J. A. FYFE, Provisional Liquidator.

#### CULVERDEN SAWMILLERS LTD.

#### RECEIVER APPOINTED

NOTICE is hereby given that an extraodinary resolution is to be passed resolving:

"That the company cannot by reason of its liabilities continue its business, and that it is advisable to wind up, and that the company be wound up voluntarily and that Mr P. M. MacShane of Christchurch, public accountant, be nominated as liquidator of the company."

Notice is also given that a meeting of the creditors of the company will be held, in pursuance of section 284 of the Companies Act 1955, at the Chamber of Commerce Hall, Worcester Street, Christchurch, on Friday the 20th day of February 1959, at 10 o'clock in the forenoon, at which meeting a full statement of the position of the company's affairs, together with a list of the creditors, and the estimated amount of their claims will be laid before the meeting, and at which meeting the creditors, in pursuance of section 285 of the said Act, may nominate a person to be the liquidator of the company and, in pursuance of section 286 of the said Act, may appoint a committee of inspection. a committee of inspection.

Any creditor may appoint a proxy.

S. D. PURCELL, Secretary.

87 Worcester Street, Christchurch.

#### CHARMONTE MODELS (GREYMOUTH) LTD.

#### Notice of Meeting of Creditors

In the matter of the Companies Act 1955 and in the matter of Charmonte Models (Greymouth) Ltd.

NOTICE is hereby given that, pursuant to section 362 of the Companies Act 1955, Charmonte Models (Greymouth) Ltd. has duly entered in its minute book on Tuesday, 10 February 1959, the following extraordinary resolutions:

"1. That the company by reason of its liabilities cannot

continue in business.

'2. That it is advisable that the company should be wound

up and that the company be wound up voluntarily.

"3. That Mr C. H. Perkins, public accountant, of Christchurch, be nominated as liquidator of the company."

church, be nominated as liquidator of the company."

And that a meeting of creditors of the said company will be held, pursuant to section 284 of the Companies Ac 1955, at the office of Messrs Pickles, Perkins, and Hadlee, Public Accountants, Shaw Savill Building, corner of High and Cashel Streets, Christchurch, on Friday, the 20th day of February 1959 at 3.30 p.m., at which meeting a full statement of the position of the company's affairs, together with a list of the creditors and the estimated amount of their claims will be laid before the meeting and at which meeting the creditors in pursuance of section 285 of the said Act may nominate a person to be liquidator of the company and in pursuance to section 286 of the said Act may appoint a committee of inspection. inspection.

The attention of creditors is drawn to the fact that proxies

required for voting at the above meeting must be lodged with the Secretary, P.O. Box 2024, Christchurch, not later than Thursday, 19 February 1959.

Dated the 10th day of February 1959.

R. A. ANDERSON, Secretary.

175

146 Manchester Street, Christchurch.

192

### HELIX ELECTRICAL PRODUCTS PTY. LTD.

ION TO CEASE TO HAVE A PLACE OF NESS IN NEW ZEALAND

NOTICE is hereby liven, pursuant to section 405 of the Companies Act 1955 that Helix Electrical Products Pty. Ltd., a company incorp ated in New South Wales, Australia, intends to cease to lave a place of business in New Zealand.

Dated this 19th day of January 1959.

J. B. HINDIN, Duly Authorised Agent.

146 Manchester Street, Christchurch.

Note—The company's heat sealing equipment is now being manufactured under licence by Weltex Plastics Ltd., 454 St. Asaph Street, Christchurch.

### OHINEMURI COUNTY COUNCIL

#### RESOLUTION MAKING SPECIAL RATE

# Bridge Renewal Loan 1958, £10,600

NOTICE is hereby given that, at a meeting of the Ohinemuri County Council held on the 11th day of February 1959, the following resolution was passed:

Pursuant to the Local Authorities Loans Act 1956 Ohinemuri County Council hereby resolves as follows:

Ohinemuri County Council hereby resolves as follows:

"That, for the purpose of providing the annual charges on a loan of £10,600 authorised to be raised by the Ohinemuri County Council under the above-mentioned Act for the purpose of meeting Council's share of the cost of renewing bridges, the said Ohinemuri County Council hereby makes a special rate of 0·139d. in the pound upon the rateable value (on the basis of the unimproved value) of all rateable property of the County of Ohinemuri, comprising the whole of the County of Ohinemuri, and that the special rate shall be an annual-recurring rate during the currency of the loan and be payable yearly on the 21st day of August in each and every year during the currency of the loan, beard a period of 20 years, or until the loan is fully paid off."

Dated at Paeroa this 11th day of February 1959.

A. A. JENKINSON, County Clerk.

#### MOSGIEL BOROUGH COUNCIL

#### RESOLUTION MAKING SPECIAL RATE

PURSUANT to the Local Authorities Loans Act 1956, the Mosgiel Borough Council hereby resolves as follows:

Mosgiel Borough Council hereby resolves as follows:

"That, for the purpose of providing the annual charges on a loan of thirty-four thousand pounds (£34,000) authorised to be raised by the Mosgiel Borough Council under the abovementioned Act for the purpose of constructing sewerage extensions and a sewage pumping station within the Borough of Mosgiel, the said Mosgiel Borough Council hereby makes a special rate of one penny (1d.) in the pound (£) upon the rateable value (on the basis of the unimproved value) of all rateable property of the Borough of Mosgiel, comprising the whole of the Borough of Mosgiel; and that the special rate shall be an annual-recurring rate during the currency of the loan and be payable yearly on the 1st day of April in each and every year during the currency of the loan, being a period of thirty (30) years, or until the loan is fully paid off."

The above resolution was duly passed at a meeting of the

The above resolution was duly passed at a meeting of the Mosgiel Borough Council held on the 9th day of February 1959.

W. P. HARTSTONGE, Mayor. A. W. McLEAN, Town Clerk.

188

### KIWITEA COUNTY COUNCIL

# TOWN AND COUNTRY PLANNING ACT 1953

In accordance with the provisions of the code of ordinances applicable to the undisclosed district scheme for the County of Kiwitea under the above Act, public notice is hereby given that the Council proposes to consent to the conditional use of a section of land proposed to be purchased by Mr Norman George Johnson, garage proprietor, of Cheltenham, as an extension of his business premises in an area zoned as rural under the scheme.

The Council contemplates requiring Mr Johnson to grant

The Council contemplates requiring Mr Johnson to grant to it a drainage easement over the section which he proposes

Any owner or occupier of property may object to the proposed use of the property, by notice in writing delivered to the Council at any time within one month after the first notification of this proposal (being the date hereof). Every such notice shall state the grounds of the objection. Before arriving at its decision the Council will take into account every objection received as aforesaid.

D. E. FLEURY, County Clerk. Kimbolton, 14 February 1959. 187

FRIENDLY SOCIETIES ACT 1909

#### ADVERTISEMENT OF CANCELLING

Notice is hereby given that the Registrar of Friendly Societies has, pursuant to section 70 of the Friendly Societies Act 1909, by writing under his hand dated this 12th day of February 1959, cancelled the registry of Elim Division No. 5 of the National Division Order of Sons of Temperance of New Zealand (Register No. 170/7), held at Christchurch, on the ground that the said branch has ceased to exist.

S. BECKINGSALE, Registrar.

# THE MINING ACT 1926

Notice is hereby given that, by Application No. 4 of 1959, J. A. Sim, of Dunedin, solicitor, will apply to the Warden's Court at Cromwell on the 11th day of March 1959 for a licence to divert one-fortieth head of water for domestic and irrigation purposes from a spring in the bed of the Arrow River by means of a water race commencing alongside Section 110, Block VIII, Shotover Survey District, and proceeding easterly 250 yards through Crown lands, and applicant's freehold, to a house on applicant's land.

Objections must be filed in the Registrar's Office, Cromwell, and notified to applicant at least three days before the date of hearing.

Dated the 6th day of February 1959.

J. A. SIM.

by his Solicitor, Jas. C. Parcell.

197

W. E. OSMAND, Mining Registrar.

### THE NEW ZEALAND GAZETTE

The New Zealand Gazette is published on Thursday evening of each week, and notices for insertion must be received by the Government Printer before 12 o'clock of the day preceding publication.

Subscriptions—The subscription is at the rate of £5 5s. per calendar year, including postage, payable in advance. Single copies of the Gazette as follows:

For the first 16 pages, 6d., increasing by 6d. for every subsequent 8 pages or part thereof.

Advertisements are charged at the rate of 9d. per line for the first insertion, and 6d. per line for the second and any

subsequent insertions. All advertisements should be written on one side of the paper, and signatures, etc., should be written in a legible hand.

The number of insertions required must be written across the face of the advertisement.

#### STATUTORY REGULATIONS

Under the Regulations Act 1936, statutory regulations of general legislative force are no longer published in the New Zealand Gazette, but are supplied under any one or more of the following arrangements:

All regulations serially as issued (punched for filing), subscription £2 per calendar year in advance.
 Annual volume (including index) bound in buckram, 35s. per volume. (Volumes for years 1936-37 and 1939-42 are out of print.)
 Separate regulations as issued.

The price of each regulation is printed thereon, facilitating the purchase of extra copies.

Orders should be placed with the Government Printer, Publications Branch, Wellington C. 1. Separate copies of regulations may also be purchased from the Printing and Stationery Department, 130 Oxford Terrace, Christchurch, or from the Chief Post Offices at Auckland and Dunedin.

# **GOVERNMENT PUBLICATIONS**

The following publications are obtainable from the Government Printer, at Wellington and Christchurch or through the Chief Post Offices at Auckland and Dunedin.

Free Postage: All publications sold by the Department are now post free—except that when trade discount is allowed, postage or freight is payable by the purchaser.

All references to postage in previous lists, catalogues, etc., should be amended accordingly.

# REPORT OF THE ROYAL COMMISSION ON LOCAL AUTHORITIES FINANCE

This report, recently released, deals with local authorities, revenues, capital works, and miscellaneous associated matters and contains conclusions reached by the Commission.

172 pages. Price 10s.

#### CIVIL AIRCRAFT ACCIDENT REPORT

No. 25/3/884 involving Bristol Freighter Aircraft ZK-AYH near Harewood Airport, Christchurch, New Zealand, on 21 November 1957.

Price 10s.

# GRASSLANDS OF NEW ZEALAND

By Sir E. Bruce Levy

322 pages, illustrated.

.Price 26s. 6d.

# ARABLE FARM CROPS OF NEW ZEALAND

By J. W. HADFIELD

322 pages, illustrated. Price 28s. 6d.

#### THE TREES OF NEW ZEALAND

By L. Cockayne and E. Phillips Turner

Fourth Edition, revised in part, 1958

Earlier editions of this book have proved immensely popular with teachers, students, and many others as a guide to identifying quickly and accurately, trees encountered in country districts, botanical gardens, and reserves.

182 pages, illustrated.

Price 25s.

#### PLANT PROTECTION IN NEW ZEALAND

comprehensive guide to professional growers, students, and home gardeners.

704 pages, heavily illustrated.

TIMBER PRESERVATION IN NEW ZEALAND

Prepared by the Timber Preservation Authority. 20 pages.

Price 1s. 6d.

# STUDENTS' FLORA OF NEW ZEALAND AND OUTLYING ISLANDS

By T. W. KIRR, F.L.S.

406 pages, bound in cloth.

Price 24s.

# FIRE SERVICE DRILL BOOK

FIRST EDITION 1957

140 pages, illustrated.

Price 2s. 6d.

# ARTIFICIAL RESPIRATION

This well-illustrated, easily read book, written by Dr T. O. GARLAND, should be in every office, factory, and home. 52 pages, illustrated. Price 3s. 6d.

ZEALAND NATIONAL FILM L DEPARTMENT OF EDUCATION LIBRARY 1958 CATALOGUE

16 MM FILMS

Price 13s.

# NEW ZEALAND OFFICIAL YEAR-BOOK 1958

1,344 pages illustrated.

Price 15s.

#### HOUSING THE CITIZEN

Although this publication is issued primarily as a guide for local authorities, it contains information of value to all who are interested in housing.

64 pages, illustrated.

Price 3s. 6d.

# HOME OWNERSHIP-HOW TO ACHIEVE IT

This booklet is a successor to Your Own Home—How? Nos. 1 and 2, and presents in revised form up-to-date information regarding low-cost houses of a conventional type more acceptable to lending institutions, together with a selection of fourteen new house designs.

36 pages, illustrated.

Price 2s. 6d.

# MECHANICS OF THE MOTOR VEHICLE (THEORY AND PRACTICE)

This copiously illustrated 364-page authoritative book is strongly recommended by the N.Z. Motor Trade Certification Board.

364 pages, illustrated.

Price 21s.

# CARPENTRY IN NEW ZEALAND

A new easy-to-follow book written with the guidance of the New Zealand Building Industry by men well versed in the building practice of this country. It contains sections on tools, plans, timber, construction, concreting, etc.

An excellent gift for the do-it-yourself handyman.

242 pages, 406 illustrations, strongly bound.

#### FARM ENGINEERING By A. W. RIDDOLLS

A most informative book dealing with levelling, drainage, irrigation, water supply, the building of woolsheds, loading ramps, haybarns, cowsheds, silos, fences, gates, and other farm structures.

442 pages, 235 illustrations.

Price 42s.

AGRICULTURAL EDU Consultative Committee R ON 1958

Price 3s. 6d.

# A DICTIONARY OF THE MAORE LANGUAGE By HERBERT W. WILLIAM'S

Sixth edition, revised and augmented under the auspices of the Polynesian Society.

532 pages.

Price 35s.

THE MAORI TO-DAY 48 pages.

Price 5s. 6d.

THE NEW ZEALAND WARS	WRITING IN NEW ZEALAND
and the pioneering period By James Cowan	THE NEW ZEALAND SHORT STORY - PART 1  By M. K. Joseph Price 1s. 6d.
Vol. I. 1845–1864.	THE NEW ZEALAND SHORT STORY - PART 2
472 pages, illustrated. Price 45s.  Vol. II. The Hauhau Wars, 1864–1872.	By M. K. Joseph Price 1s. 6d.  PIONEERS AND PROFESSIONALS
560 pages, illustrated. Price 45s.	By IAN A. GORDON Price 1s. 6d.
THE MAORI AS HE WAS  By Elsdon Best	EARLY JOURNALS AND RECORDS  By Ian A. Gordon Price 1s. 6d.
296 pages, illustrated. Price 20s.	THE NEW ZEALAND NOVEL - PART 1
MAORI HOUSES AND FOOD STORES	By D. M. and W. K. Davin Price 1s. 6d.  THE NEW ZEALAND NOVEL - PART, 2
By W. J. PHILLIPPS 212 pages, illustrated. Price 18s.	By D. M. and W. K. Davin Price 1s. 6d.
THE MOA-HUNTER PERIOD OF MAORI CULTURE	HISTORICAL WRITING  By Michael Turnbull Price 1s. 6d.
By ROGER DUFF  400 pages, illustrated. Price 55s.	PAUL'S PENNY
400 pages, illustrated. Price 55s.  TE AO HOU (THE NEW WORLD)	A Study in Private and Public Finance
Published Quarterly by the Maori Affairs Department	By W. B. Surch Price 1s. 6d.
Annual subscription 7s. 6d. Price 2s. per copy.	HOLDING A MEETING  By Nigel and Nancy Taylor Price 1s. 6d.
POMPALLIER THE HOUSE AND THE MISSION	THE PACIFIC ISLANDS AND THE SOUTH
Compiled by J. R. Cole, Assistant Librarian, Alexander Turnbull Library	PACIFIC COMMISSION  By C. G. R. McKay Price 1s. 6d.
44 pages, illustrated. Price 2s. 6d.	RADIO IN NEW ZEALAND
THE FRENCH AT AKAROA By T. Lindsay Buick, f.r.hist.s.	By J. C. REID Price 1s. 6d.
420 pages, illustrated. Price 12s. 6d.	LISTENING TO RADIO  By J. C. Reid Price 1s. 6d.
THE COMING OF THE MAORI	PAPERMAKING IN NEW ZEALAND
By RODERICK FINLAYSON Price 1s. 6d.  THE COMING OF THE PAKEHA	By Frank Cotterell, with drawings by Roy Cowan.
By RODERICK FINLAYSON Price 1s. 6d.	Price 1s. 6d.
THE COMING OF THE MUSKET	FORESTRY IN NEW ZEALAND
By Roderick Finlayson Price 1s. 6d.  THE GOLDEN YEARS	PART ONE A FOREST
By Roderick Finlayson Price 1s. 6d.	By Frank Cotterell with drawings by Roy Cowan
THE RETURN OF THE FUGITIVES	Price 1s. 6d. Part Two
By Roderick Finlayson Price 1s. 6d.	FOREST AND MILL
CHANGES IN THE PA  By Roderick Finlayson Price 1s. 6d.	By Frank Cotterell, drawing by Roy Cowan Price 1s. 6d.
CHANGE IN THE VALLEY	THE MEANING OF ANIMAL FORM, PART ONE
By Geoffrey Nees Price 1s. 6d.	"Looking at Animals".
TE TIRITI O WAITANGI	By Andrew Packard Price 1s. 6d.
By R. M. Ross Price 1s. 6d.	THIS EARTH OF OURS
FROM KENT TO WELLINGTON PART ONE	PART ONE  By G. A. Eiby Price 1s. 6d.
Price 1s. 6d.	THIS EARTH OF OURS
FROM KENT TO WELLINGTON PART TWO	PART TWO  By G. A. Eiby Price 1s, 6d.
By Michael Turnbull Price 1s. 6d.	
OIL By James K. Baxter Price 1s. 6d.	CRICKET TENNIS SOFTBALL SWIMMING
SAWMILLING YESTERDAY	Guide Books for Teachers, Coaches, and Players.
By Ruth Dallas, illustrated by Juliet Peter	Price 2s. 6d. each.
Price 1s. 6d.	NATURE STUDY  A Handbook for Teachers
BOTANICAL DISCOVERY IN NEW ZEALAND THE RESIDENT BOTANISTS	By D. BEGGS 330 pages. Price 27s. 6d.
THE VISITING BOTANISTS	PHYSICAL EDUCATION HANDBOOK
By W. R. B. OLIVER Price, 1s. 6d. per copy.	INFANT DIVISION
THE STORY OF MINERALS IN NEW ZEALAND THE METALLIC MINERALS	A Handbook for Teachers 108 pages, illustrated. Price 22s. 6d.
By Gordon J. Williams Price 1s. 6d.	FOLK DANCES FOR JUNIOR PRIMERS, SENIOR
THE NON-METALLIC MINERALS  By GORDON J. WILLIAMS  Price 1s. 6d.	PRIMERS, AND STANDARD I 86 pages, illustrated. Price 8s. 6d.
ACTION AND WORD IN SHAKESPEARE	To page 1, and a second
By S. Musgrave Price 1s. 5d.	FOLK DANCE DIRECTIONS  Standard II to Form II
THE HIGH COUNTRY RUN	94 pages, illustrated. Price 5s.

Price 1s. 6d.

Price 1s. 6d.

90 pages.

SUGGESTIONS FOR THE TEACHING OF ARITHMETIC IN THE JUNIOR SCHOOL

Price 3s. 6d.

By John Pascoe

By Roger Duff

MOAS AND MOA-HUNTERS

#### REMINDERS

#### AN AID TO READERS AND WRITERS

Being lists of words which, by their similarity in pronunciation or through common usage, may be easily misspelt, with some notes on how to divide words.

#### GOOD NUTRITION

Principles, Menus, and Recipes

By Elizabeth Gregory, Elizabeth C. G. Wilson, and John Malcalm

Edited by MURIEL BELL Fifth Edition, 1956

144 pages, illustrated.

Price 4s

# INTRODUCED MAMMALS OF NEW ZEALAND By K. A. Wodzicki

256 pages, illustrated.

Price 12s. 6d.

#### CROWN COLONY GOVERNMENT IN NEW ZEALAND By A. H. McLintock

476 pages, illustrated.

Price 35s.

# NEW ZEALAND PARLIAMENTARY RECORD (1840-1949)

An Historical Survey of Parliament and the Parliamentary System of New Zealand

Edited by GUY SCHOLEFIELD

245 pages Crown 4to: Bound full cloth: Green.

# THE PARLIAMENT OF NEW ZEALAND AND PARLIAMENT HOUSE

Prepared by H. N. DOLLIMORE, Clerk of the House of Representatives and Clerk of Parliament

• This illustrated booklet presents a wealth of information in an easy to read manner, covering the structure, powers, functions, and procedure of Parliament. One of the illustrations is an impressive photograph of the opening of Parliament by Her Majesty Queen Elizabeth II, on 12 January 1954.

Price 2s.

#### THE NEW ZEALAND HONOURS LIST REVISED TO JULY 1956

88 pages.

Price 5s.

# PROVISIONAL GAZETTEER OF THE ROSS DEPENDENCY

By A. S. HELM

164 pages.

Price 22s. 6d.

#### AGRICULTURAL BOTANY

# By J. S. YEATES and ELLA O. CAMPBELL

This book supplies a long-felt want in this country by providing a simple explanation of the manner in which plants function and the conditions necessary for their growth. Wherever possible technical terms have been avoided, and those essential to a proper understanding of the subject have been fully explained. Over one hundred illustrations contribute to a clear exposition of the subject. As a result, although the book is primarily intended for use in schools and colleges, it is also suitable for farmers, orchardists, horticulturists, and home gardeners. gardeners.

236 pages.

Price 25s.

#### FINANCIAL STATEMENTS

By the HON. A. H. NORDMEYER, Minister of Finance

#### THE 1958 BUDGET

The 1958 Budget Statement, including statistical tables covering the Public Account; Revenue and Expenditure of the Consolidated Fund; Social Security Fund; Public Works Account; Taxation Revenue; National Development Loan Account; London Debt; Public Debt; National Income and Expenditure; etc.

68 pages.

Price 2s. 6d.

# **NEW ZEALAND ECONOMIC SURVEY 1958**

This year's Economic Survey is the eighth of an annual series dealing with recent changes in the New Zealand economy and significant economic trends in overseas countries which are likely to affect New Zealand. The usual selection of the more important economic statistics is also included.

72 pages.

Price 3s. 6d.

# THE COMPANIES ACT 1955

Price 13s.

# CUSTOMS TARIFF OF NEW ZEALAND

AS AT 1 JUNE 1956

Price 7s.

#### SCIENTIFIC PUBLICATIONS

MANUAL OF NEW ZEALAND MOLLUSCA By Henry Suter. Cloth boards. Price 45s.

MANUAL OF NEW ZEALAND MOLLUSCA (ATLAS OF

By HENRY SUTER. Cloth bound. Price 35s.

CATALOGUE OF THE PLANTS OF NEW ZEALAND Indigenous and Naturalised Species. By T. F. CHEESEMAN F.L.S., F.Z.S. Price 1s.

#### New Zealand Board of Science and Art

Bulletin No. 1—NEW ZEALAND BROWN COALS, with Special Reference to their Use in Gas-producers. By H. RAND, M.A., B.SC., and W. O. R. GILLING, M.A., B.SC., National Research Scholars, Education Department. Price 2s.

ulletin No. 2—HISTORY OF THE PORTOBELLO MARINE FISH-HATCHERY. By the Hon. Geo. M. THOMPSON, M.L.C., F.L.S., F.N.Z.INST. Illustrated. Price 7s. 6d., paper cover.

Manual No. 6—PLACE NAMES OF BANKS PENINSULA. By J. C. Andersen. Cloth, 13s. 6d.

Manual No. 7—BRACHIOPOD MORPHOLOGY. By the late Dr. J. A. THOMSON. Cloth, 17s.

# Department of Scientific and Industrial Research Bulletins

BULLETIN No. 98
Introduced Mammals of New Zealand. By K. A. Wodzicki. Price 12s. 6d.

**BULLETIN No. 99** 

The Poisonous Plants in New Zealand, By H. E. CONNOR. Price: Paper cover, 3s. 3d.

BULLETIN No. 100
Catalogue of the Diptera of the New Zealand Sub-region.
By D. MILLER. Price 13s. 6d.

BULLETIN No. 101
A Revised List of Plant Diseases in New Zealand. By
R. M. BRIAN and JOAN M. DINGLEY. Out of print.

BULLETIN No. 102

A Revision of the Melolonthinae of New Zealand. Part I: The Adult Beetles, by B. B. Given. Part II: Final Instar Larvae, by J. M. HAY and B. B. Given. Price 12s.

BULLETIN No. 103

New Zealand - American Fiordland Expedition. Compiled by A. L. Poole. Price 7s. 6d.

BULLETIN No. 104
A Statistical Study of Linen Flax Crop Records. By G. M. WRIGHT. Price 2s. 6d.

BULLETIN No. 105
List of New Zealand Polychaetes. Based on the manuscript of the late Sir William Benham. By Marion L. Fyfe. Price 5s.

BULLETIN No 106 Aphids of New Zealand. By W. Cotter. Price 42s.

#### CONTENTS

			PAGE
Advertisements			182
APPOINTMENTS, ETC			172
BANKRUPTCY NOTICES			181
Defence Notices			170
LAND TRANSFER ACT NOTICES	******		182
Miscellaneous—			
Customs Acts: Decisions Under the Land Districts: Land Reserved, Revoked,	etc		178 173
Maori Affairs Act: Notice			175
Meat Act: Notice Meteorological Table			173 176
Mining Privileges Struck Off Register			180
Motor Drivers Regulations: Notices Officiating Ministers			175 172
Public Works Act: Land Taken, etc.			174
Regulations Act: Notice			181
Reserve Bank Statement Sales Tax Act: Licences Granted, Surre	endered,	or	180
Revoked	*****		179 179
Standards Act: Notices Traffic Regulations: Notices		·:	175
m A - A - A - A - NT-Aires	******		173
Vesting of Reserves in Crown			180
O Company was W	· · · · · · · · · · · · · · · · · ·	1 57	170

PROCLAMATIONS, ORDERS IN COUNCIL, AND WARRANTS 157–170

36